### ENVIRONMENTAL INVESTIGATIONS AT THE PADUCAH GASEOUS DIFFUSION PLANT AND SURROUNDING AREA McCRACKEN COUNTY, KENTUCKY

VOLUME V FLOODPLAIN INVESTIGATION

#### PART B FLOODPLAIN MAPS

Prepared by

Department of the Army Engineer District Nashville P.O. Box 1070 Nashville, TN 37202-1070

Volume 5B of 5

May 1994 Final Report

Prepared for

Department of Energy Oak Ridge Operations Paducah Site Office P.O. Box 1410 Paducah, KY 42001

## ENVIRONMENTAL INVESTIGATIONS AT THE PADUCAH GASEOUS DIFFUSION PLANT AND SURROUNDING AREA McCRACKEN COUNTY, KENTUCKY

VOLUME V FLOODPLAIN INVESTIGATION

#### PART B FLOODPLAIN MAPS

Prepared by

 $\langle \rangle$ 

Department of the Army Engineer District Nashville P.O. Box 1070 Nashville, TN 37202-1070

Volume 5B of 5

May 1994 Final Report

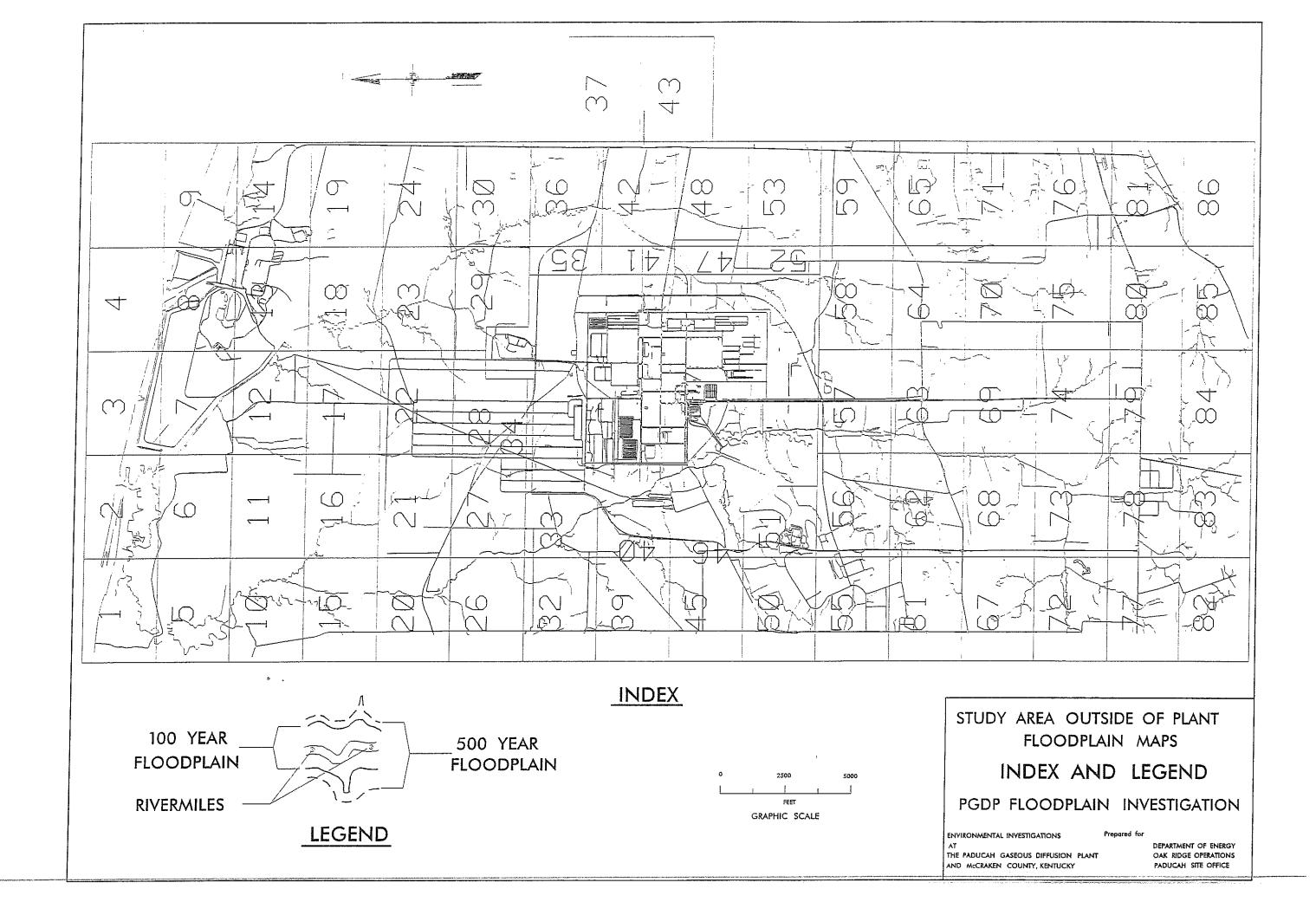
Prepared for

Department of Energy Oak Ridge Operations Paducah Site Office P.O. Box 1410 Paducah, KY 42001 THIS INVESTIGATION WAS CONDUCTED UNDER UNITED STATES DEPARTMENT OF ENERGY INTERAGENCY AGREEMENT NO. DE-AI05-920R22026. THIS REPORT IS THE PROPERTY OF THE UNITED STATES DEPARTMENT OF ENERGY AND MAY NOT BE REPRODUCED WITHOUT PERMISSION.

ana perior di casta da periore de la constitución de la constitución de la casta de la constitución de la const

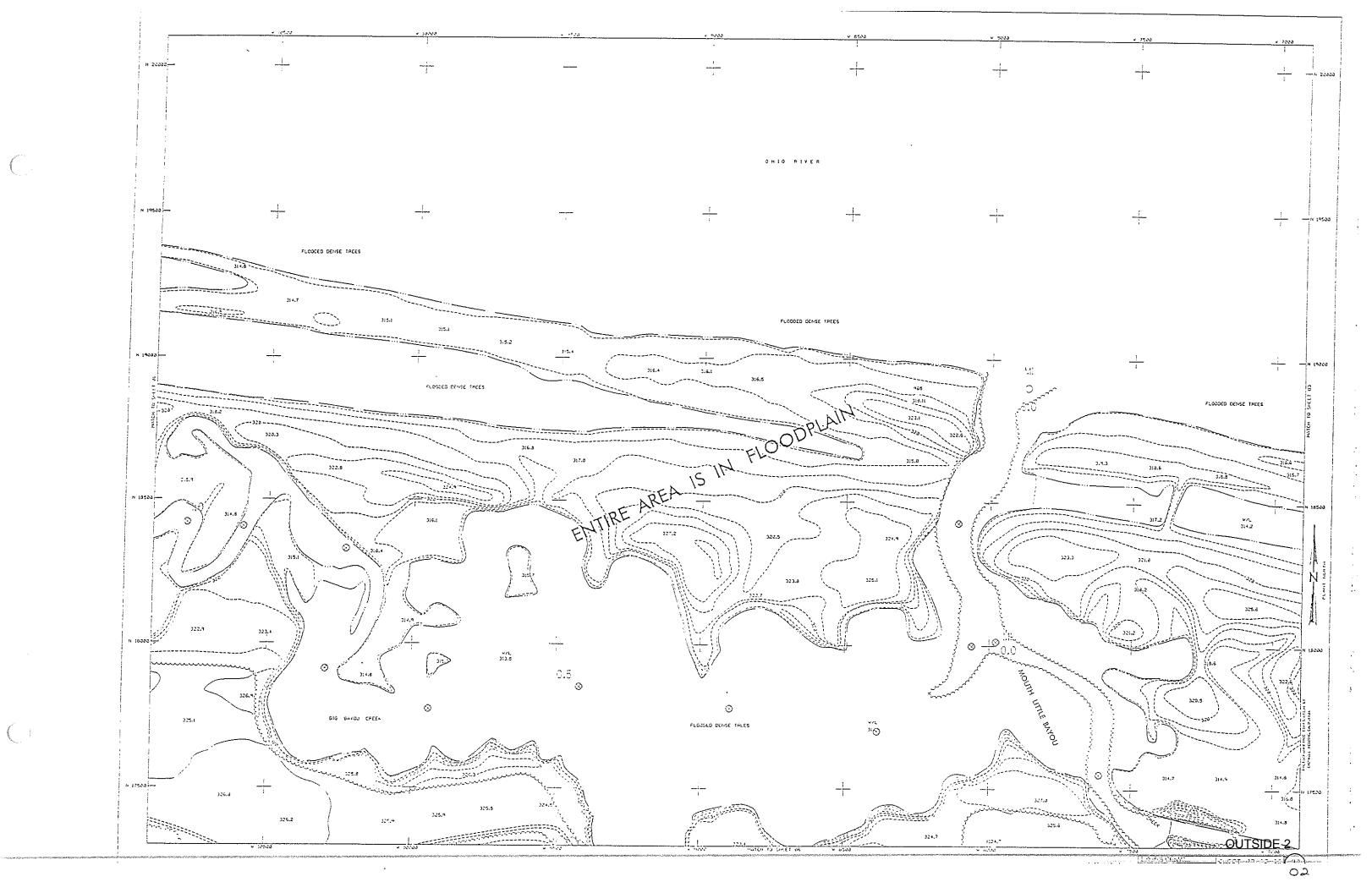
-

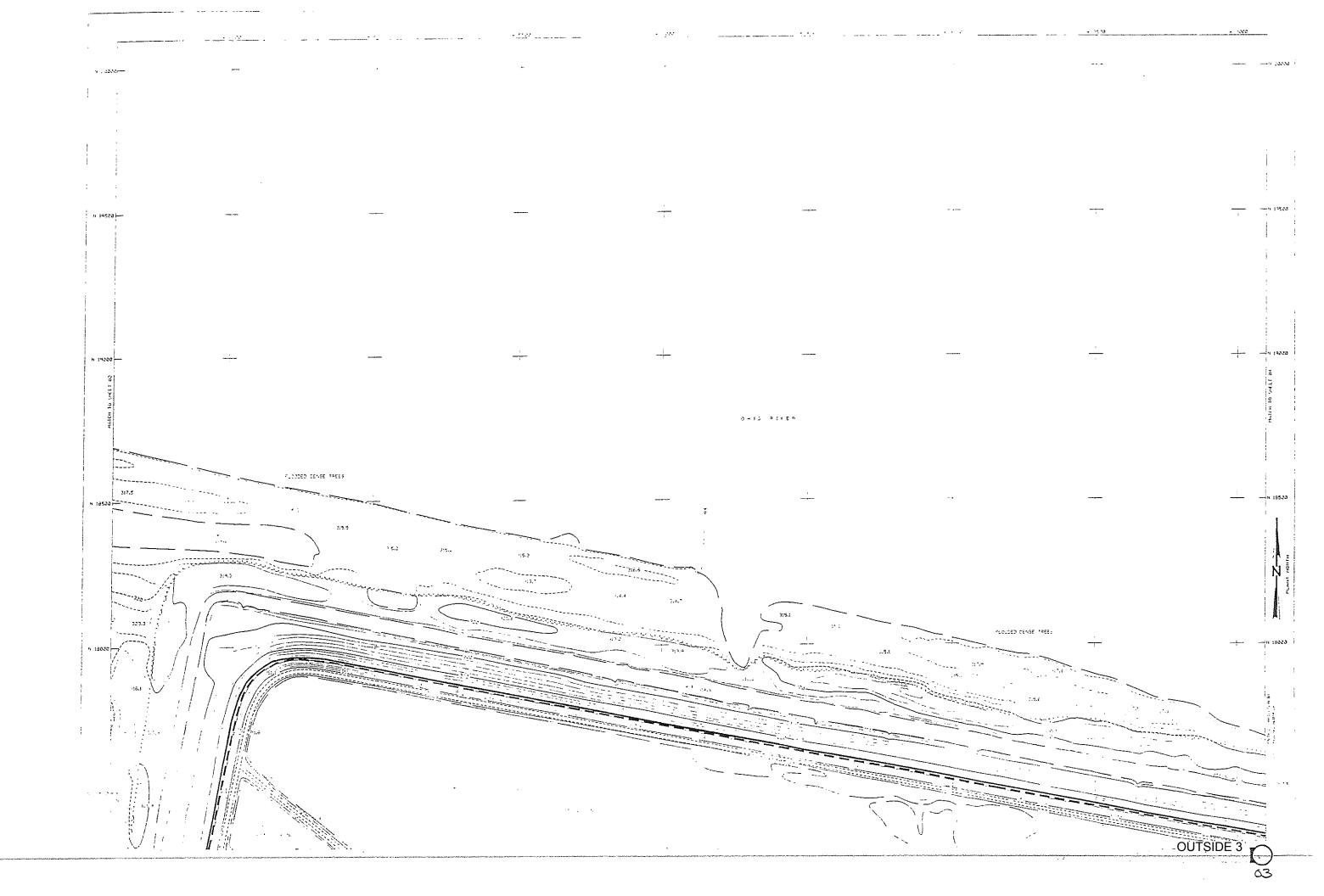
# FLOODPLAIN MAPS OUTSIDE OF PLANT AREA




C i



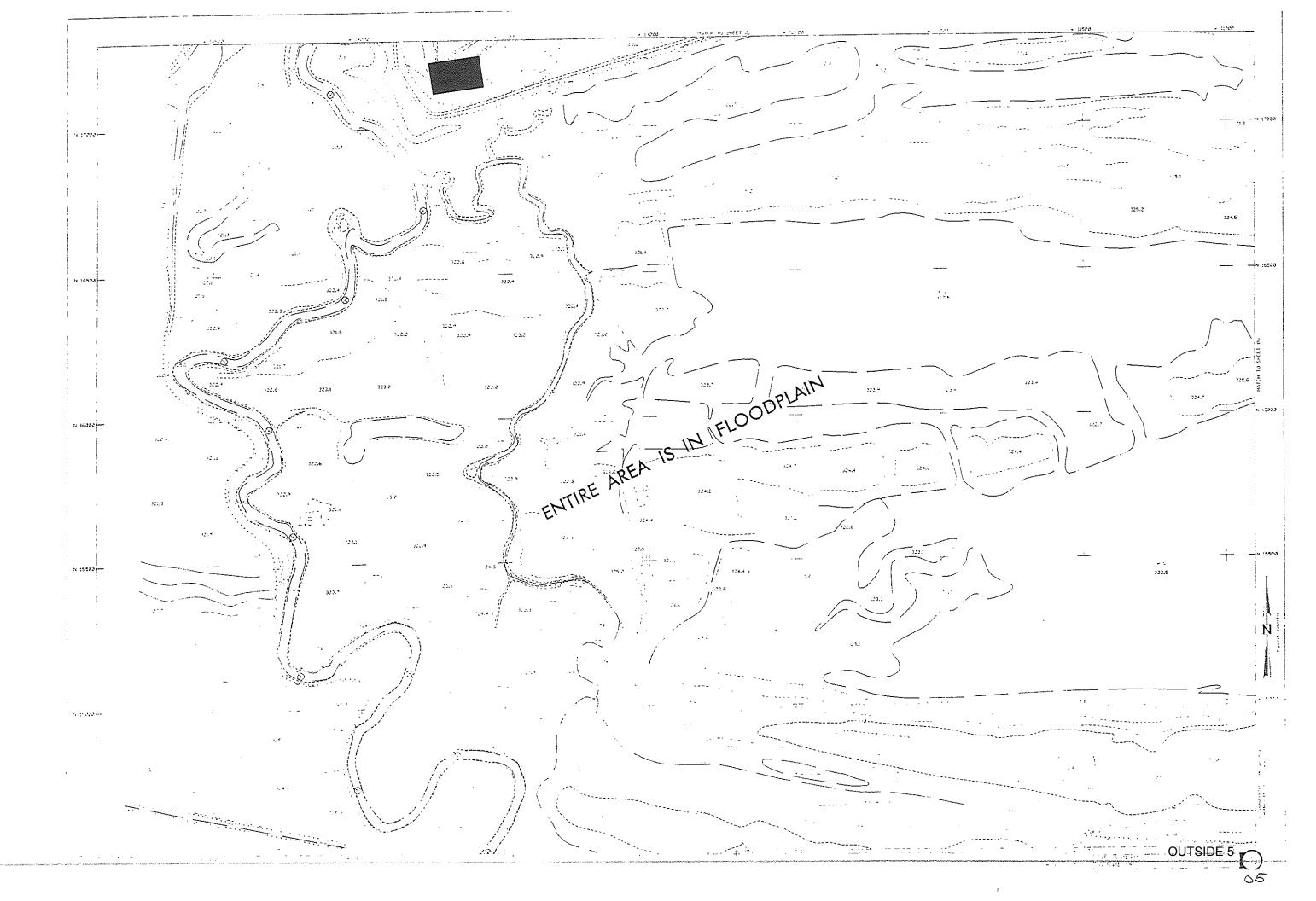




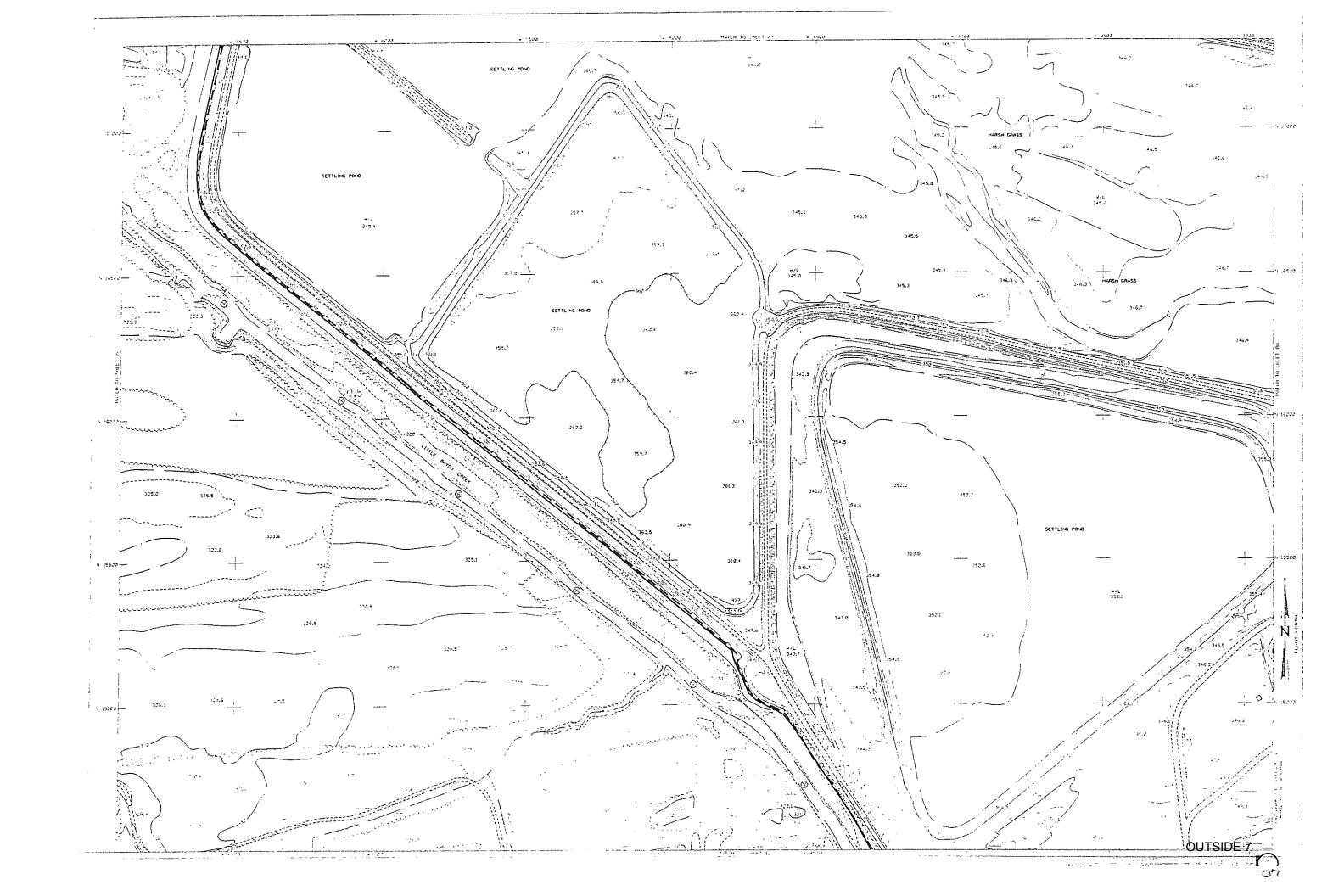


.

Ċ

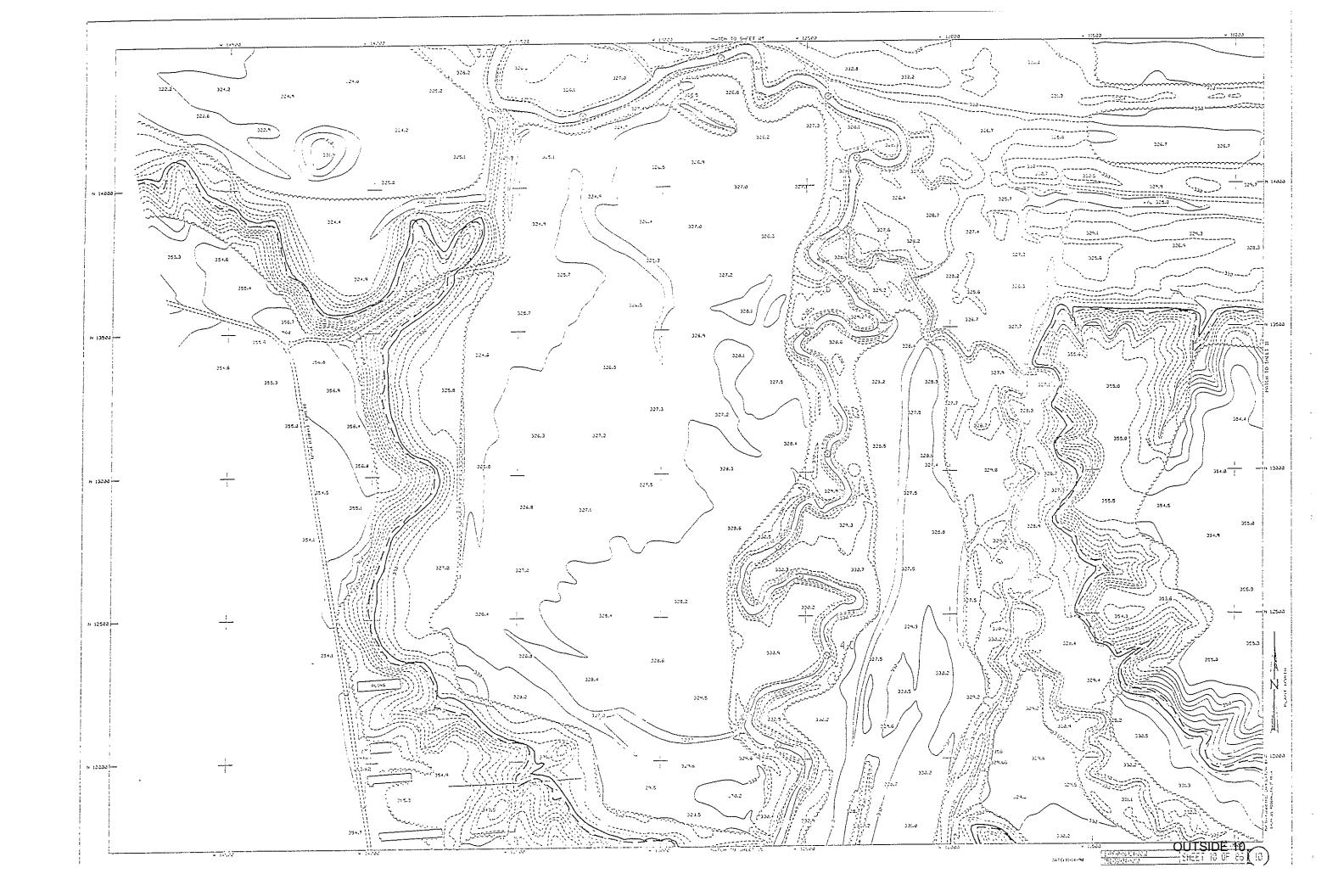






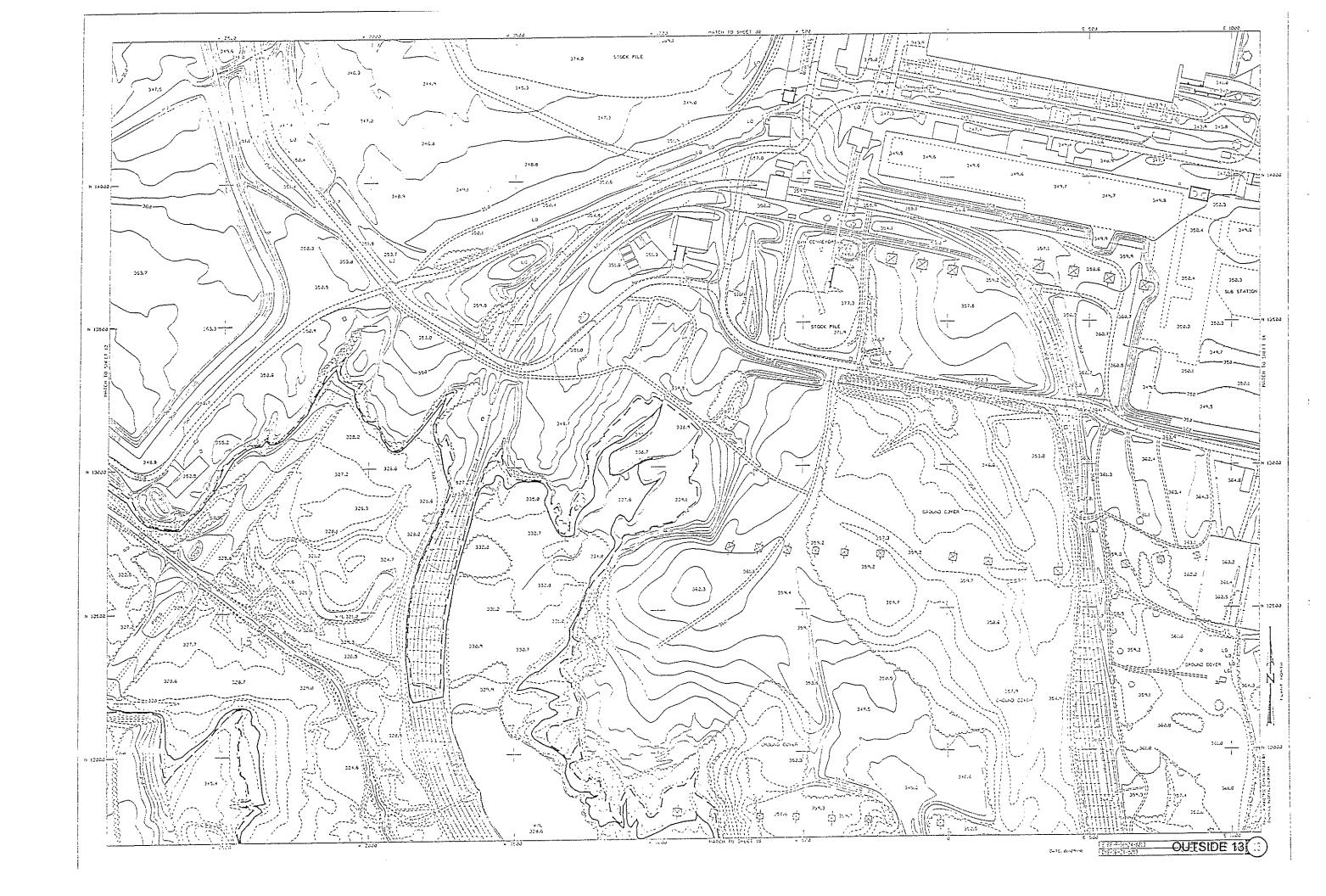


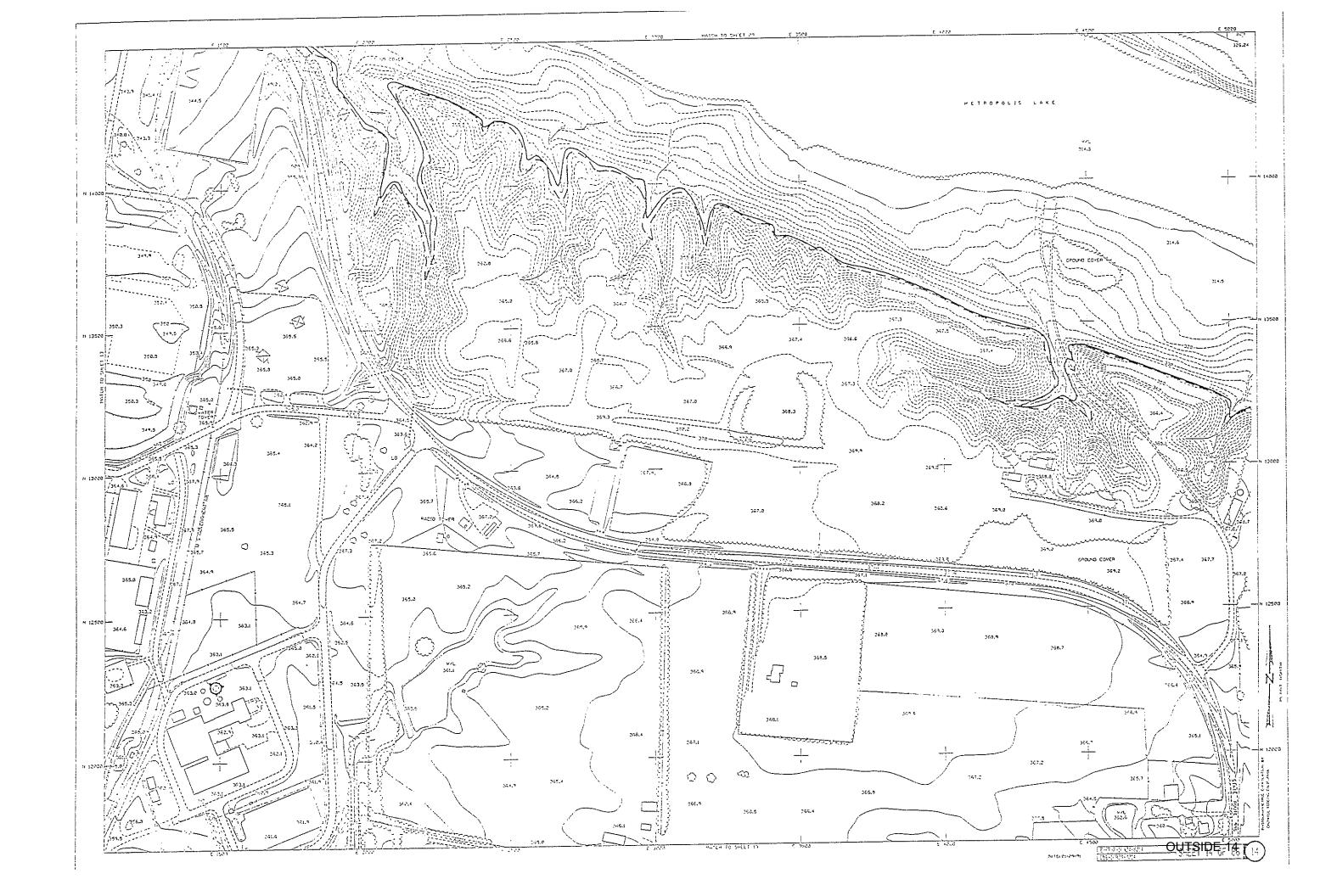


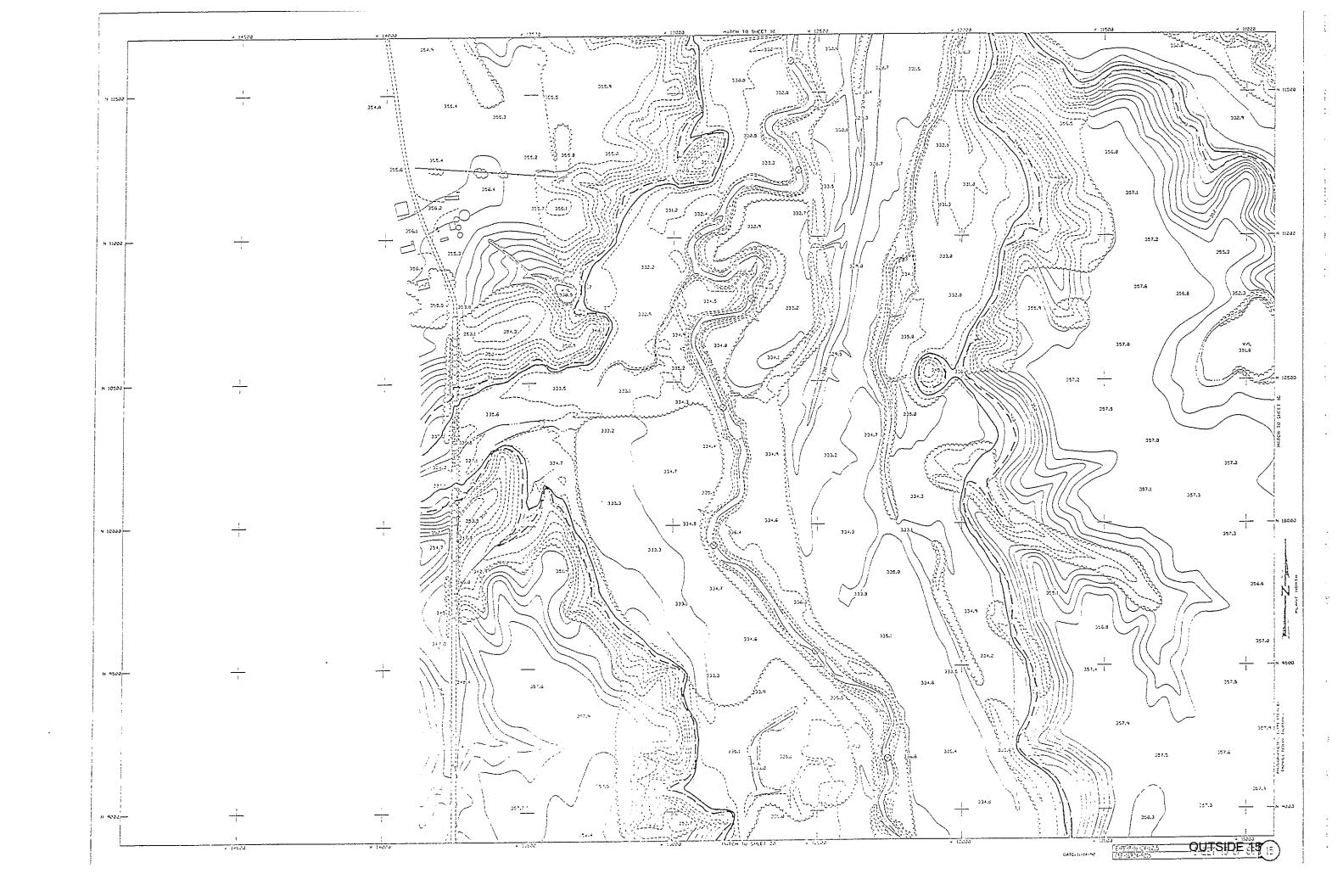


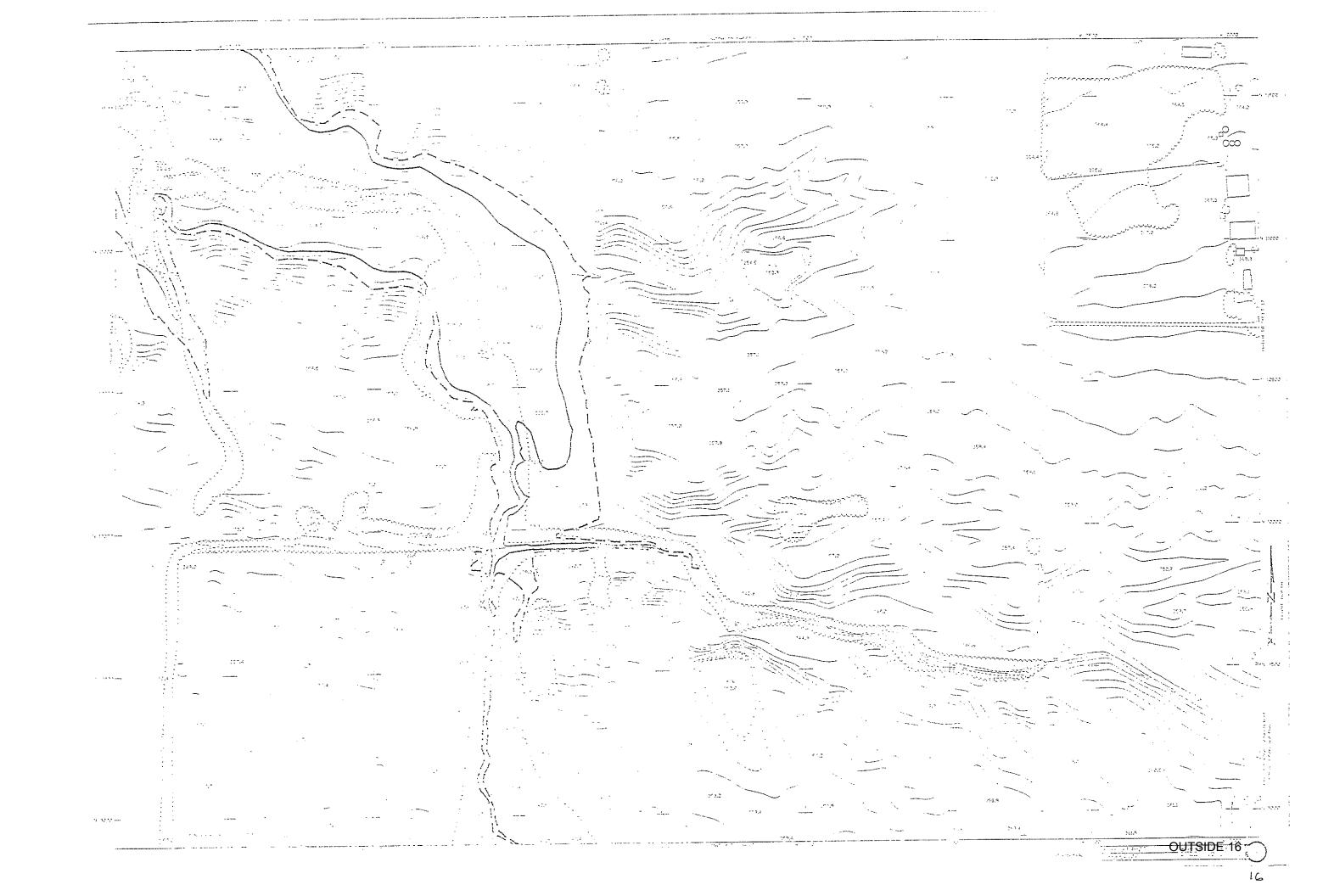


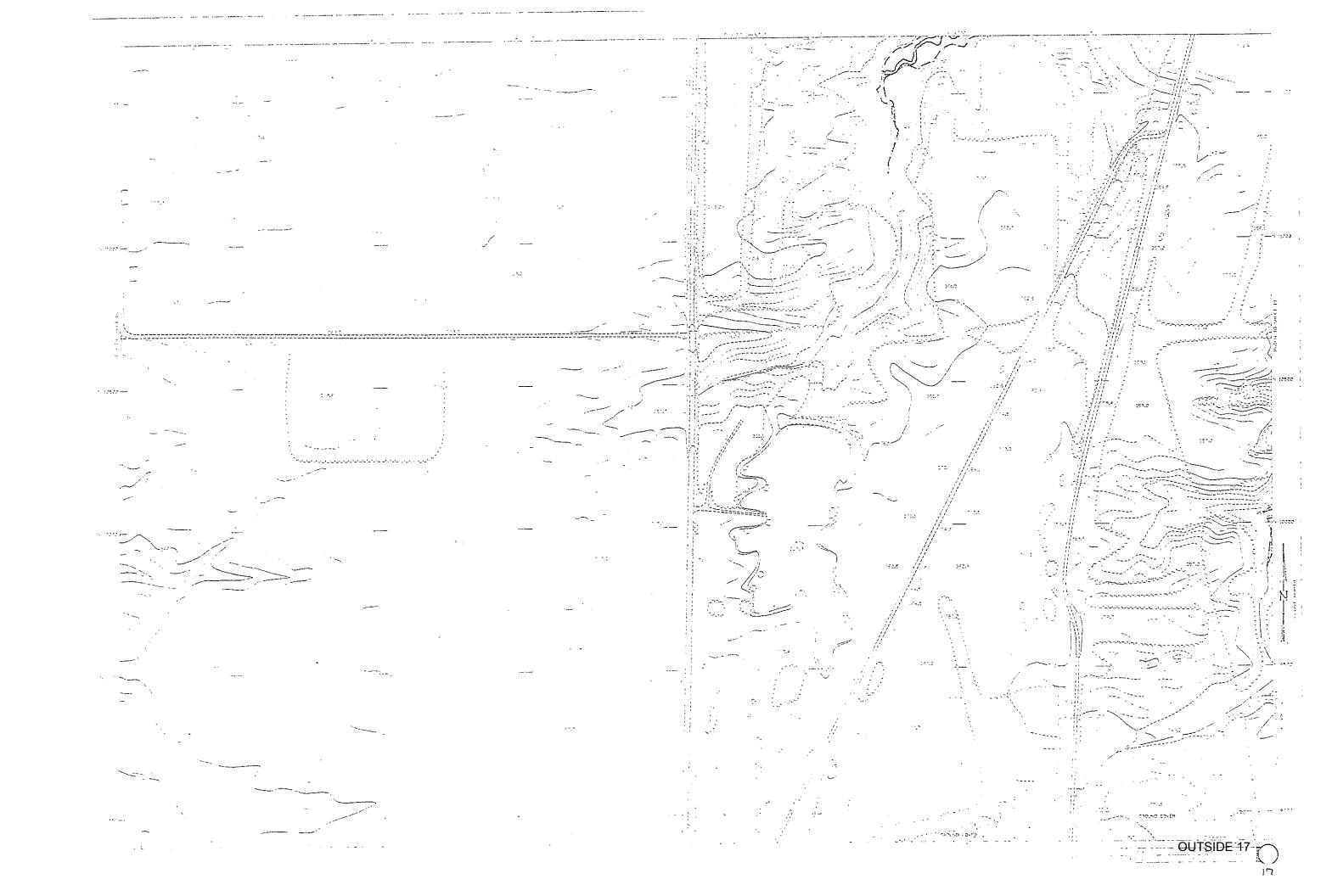




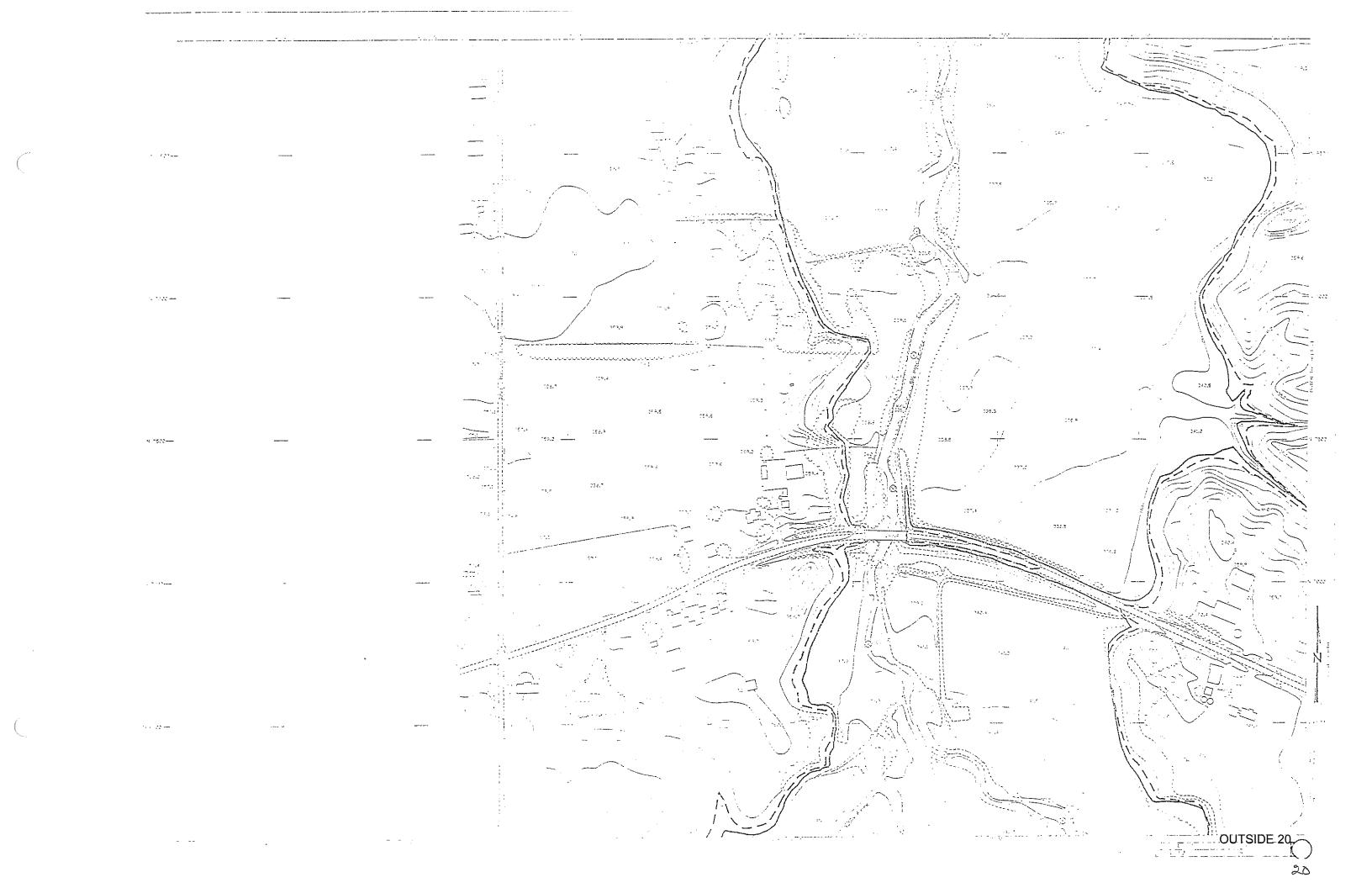


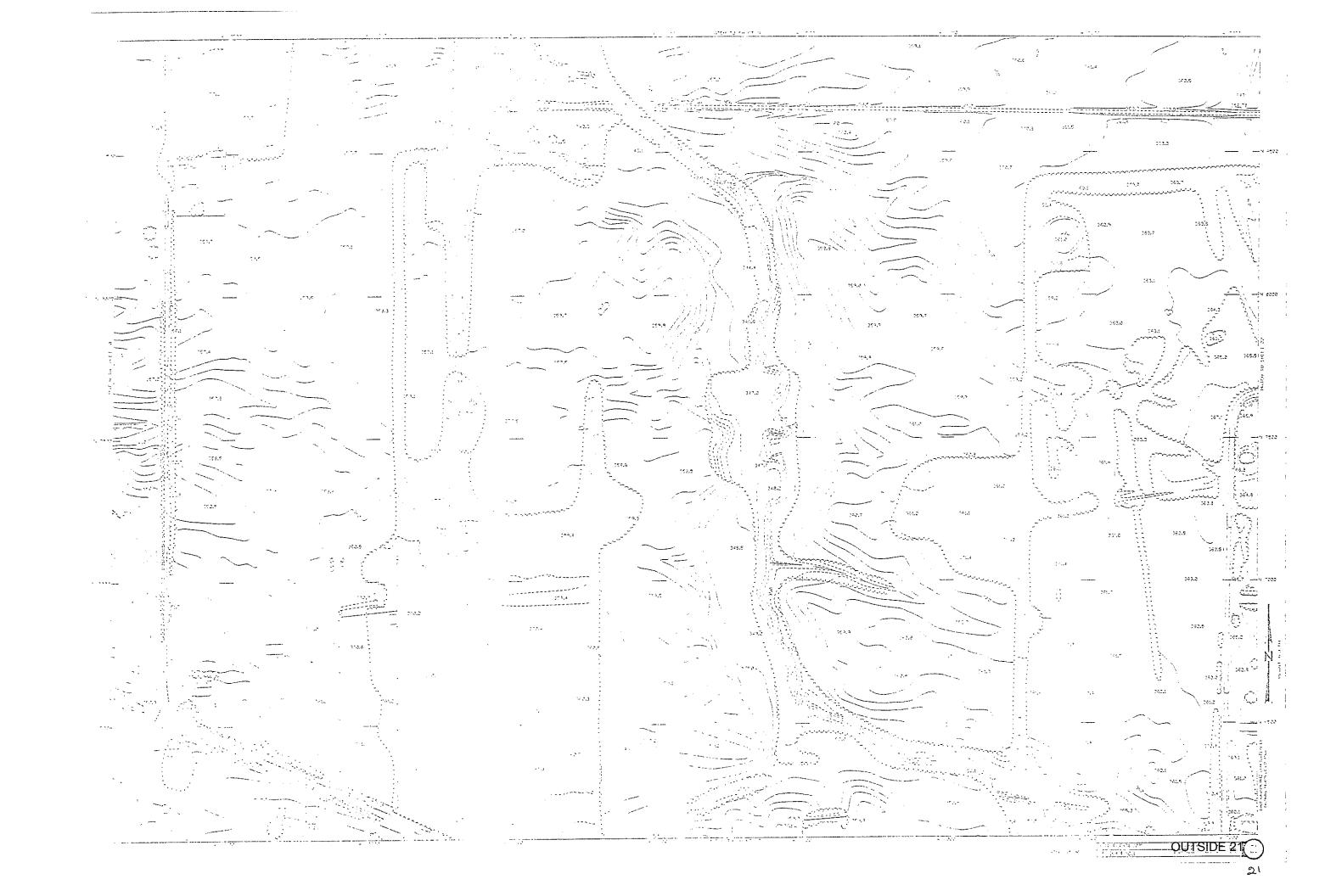


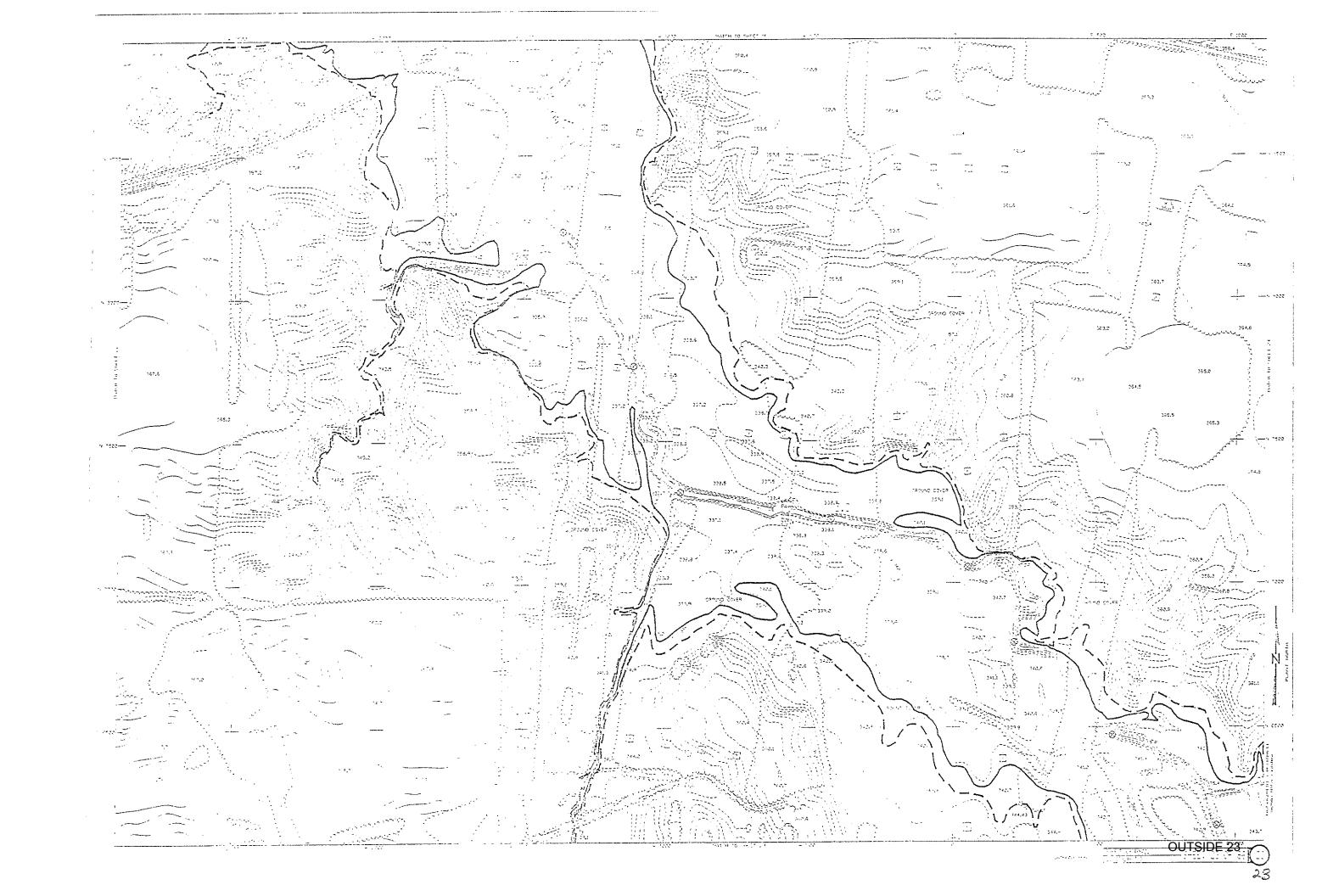


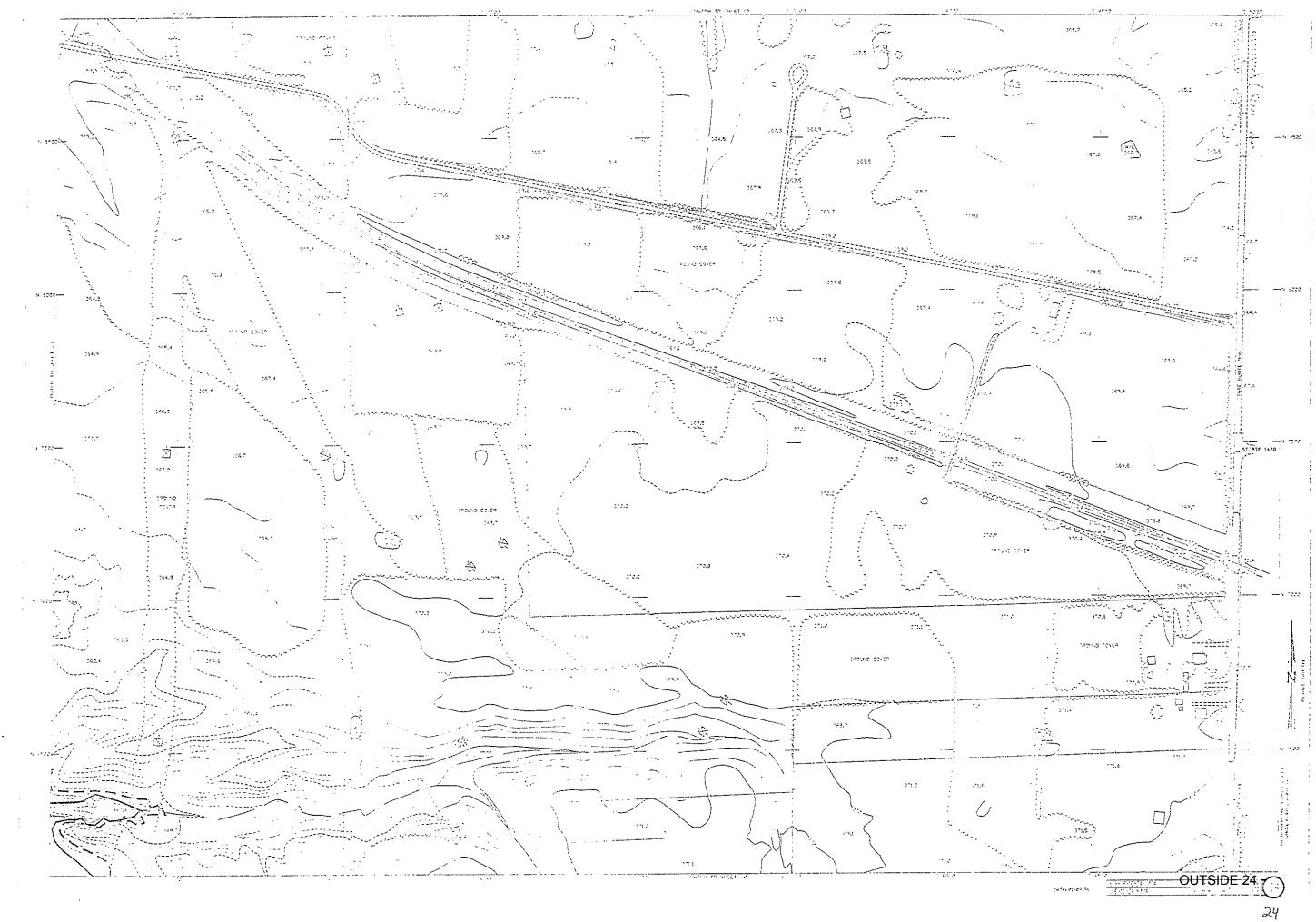


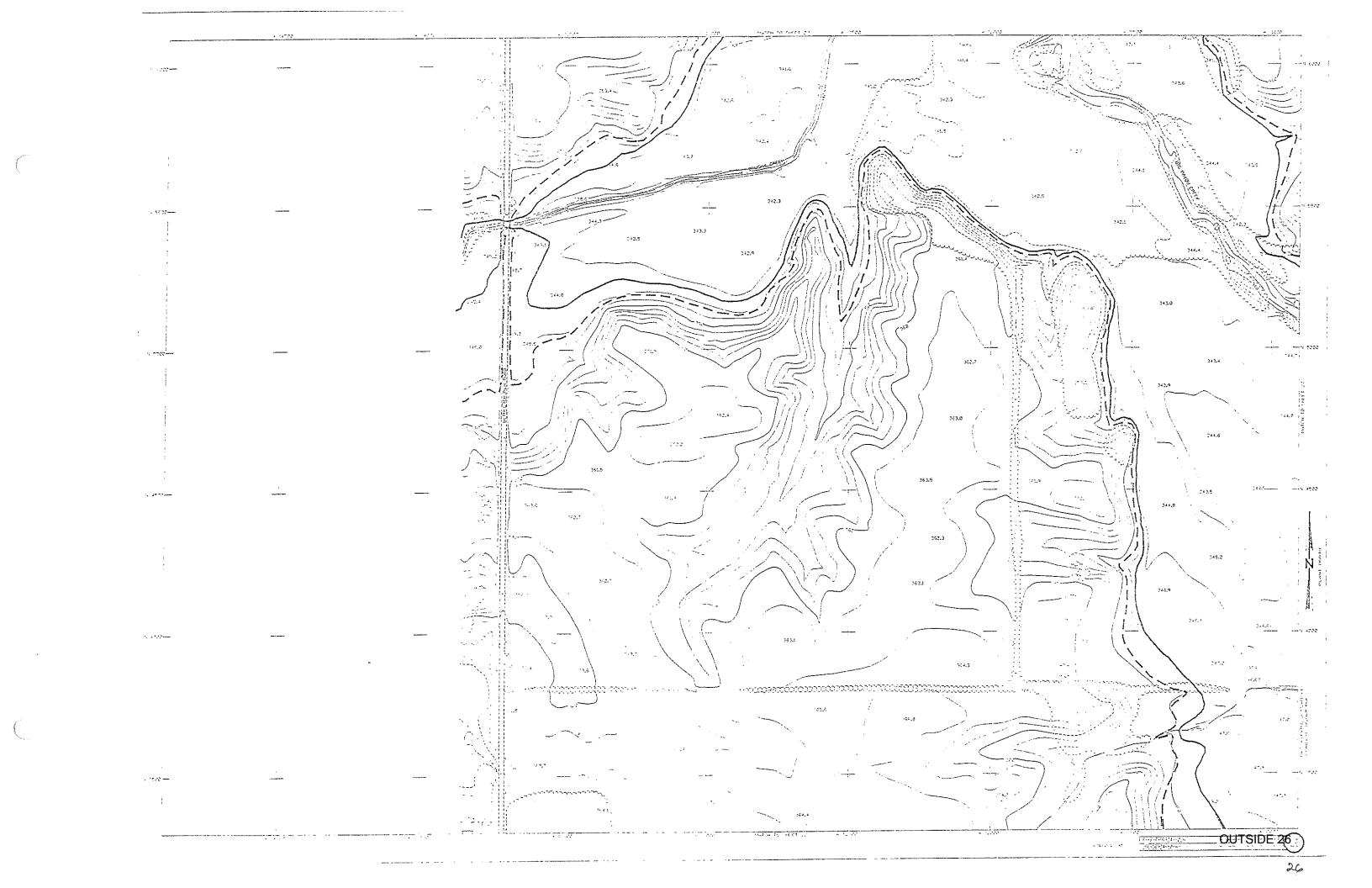




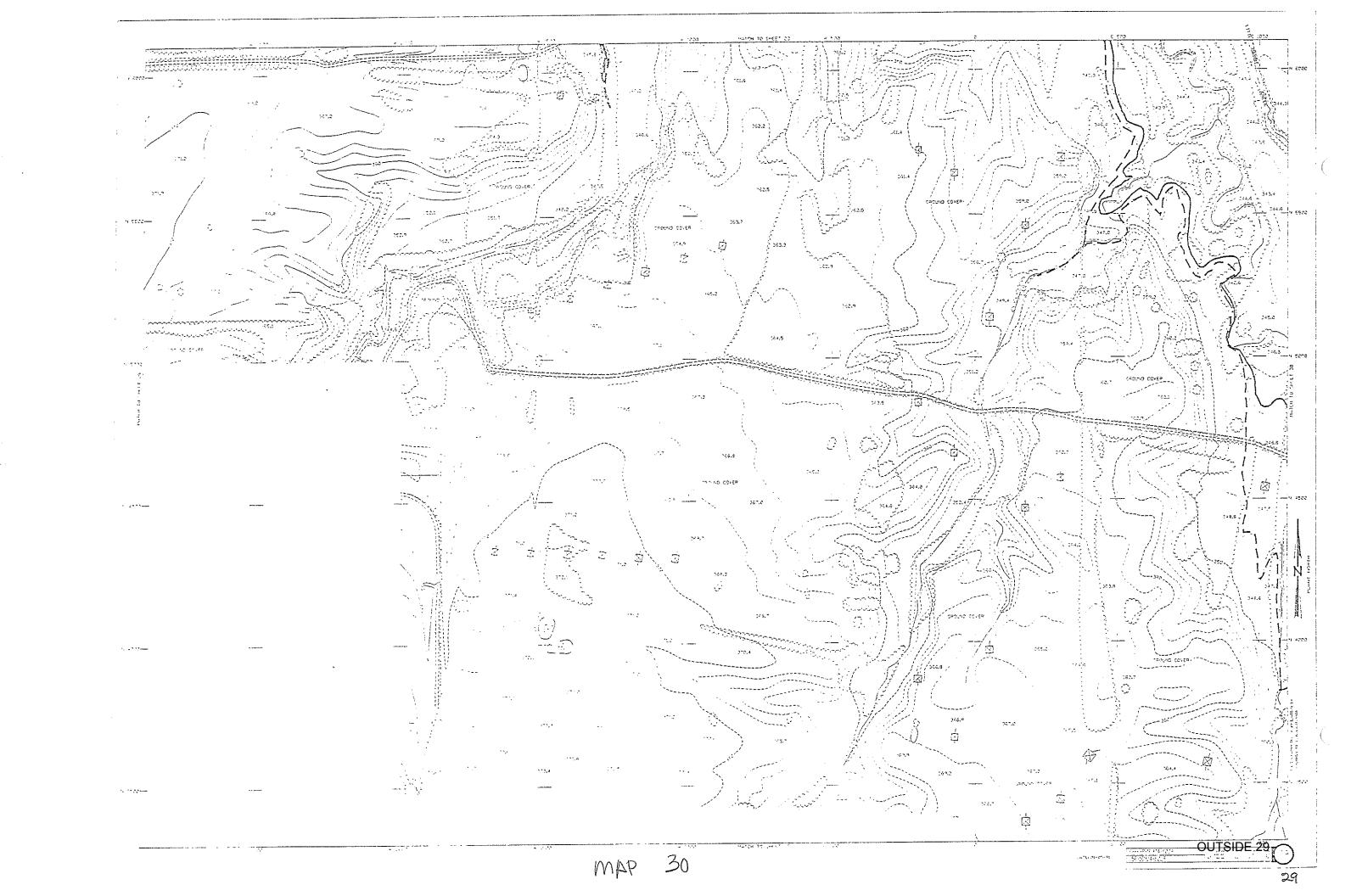


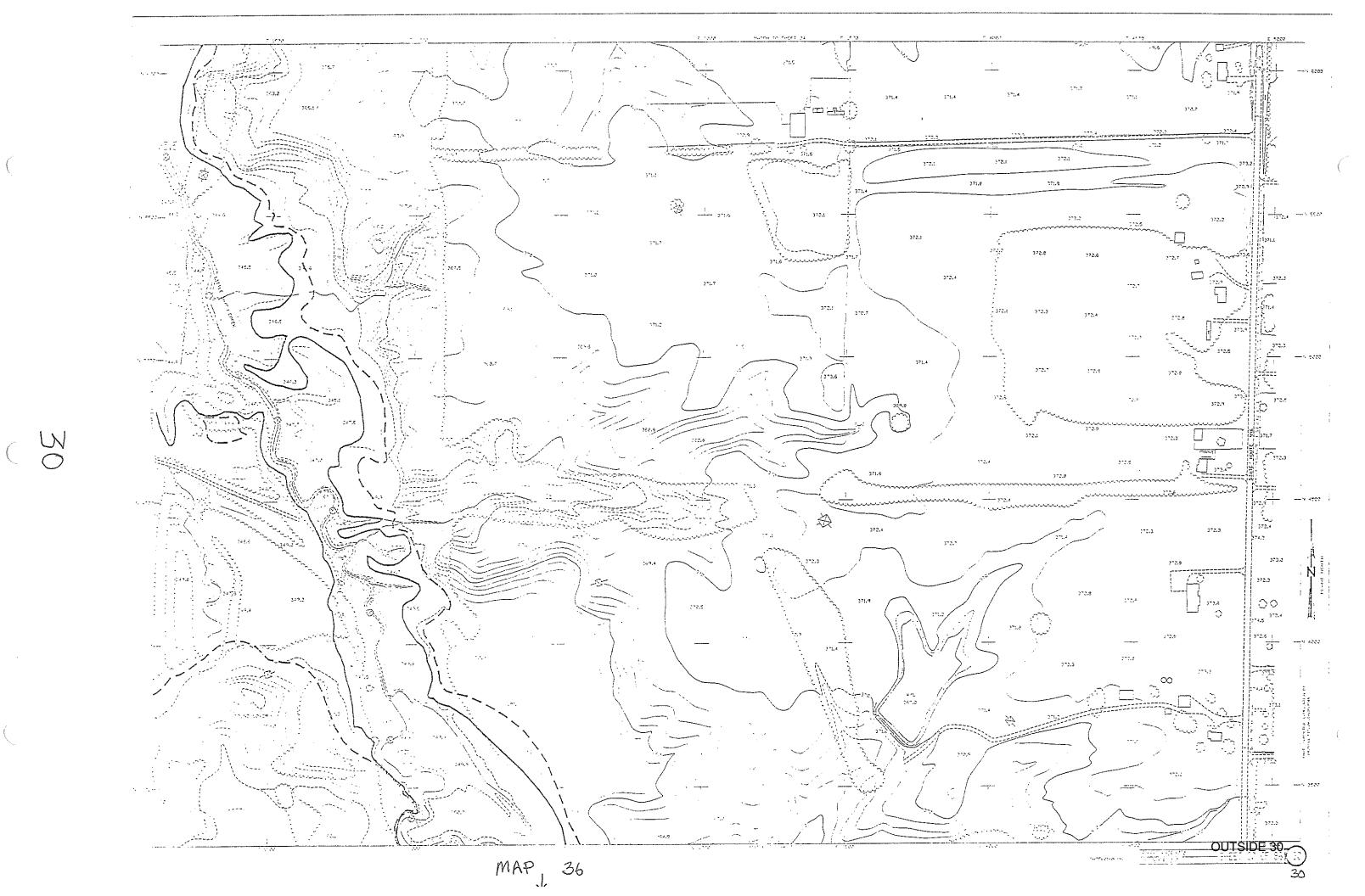


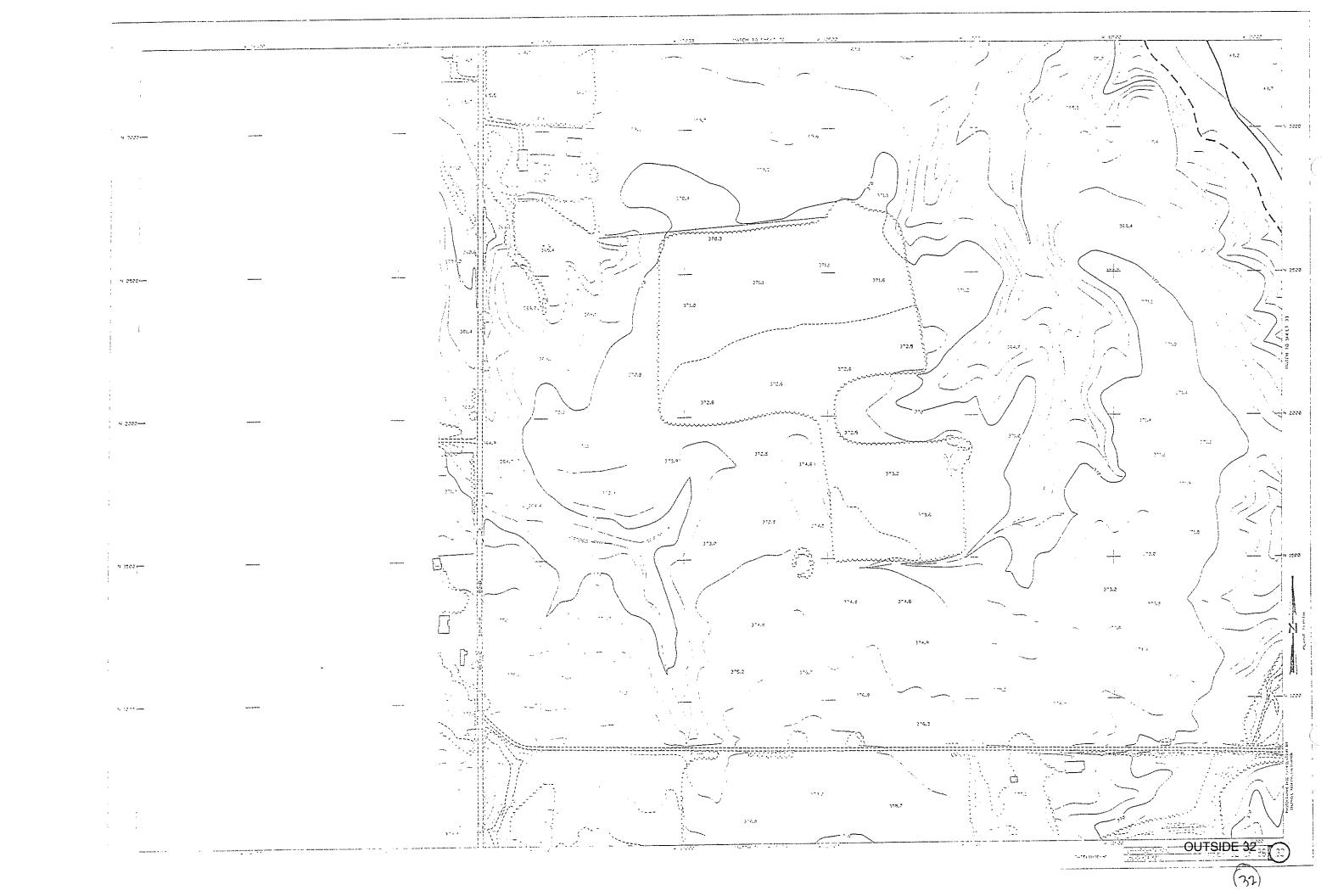


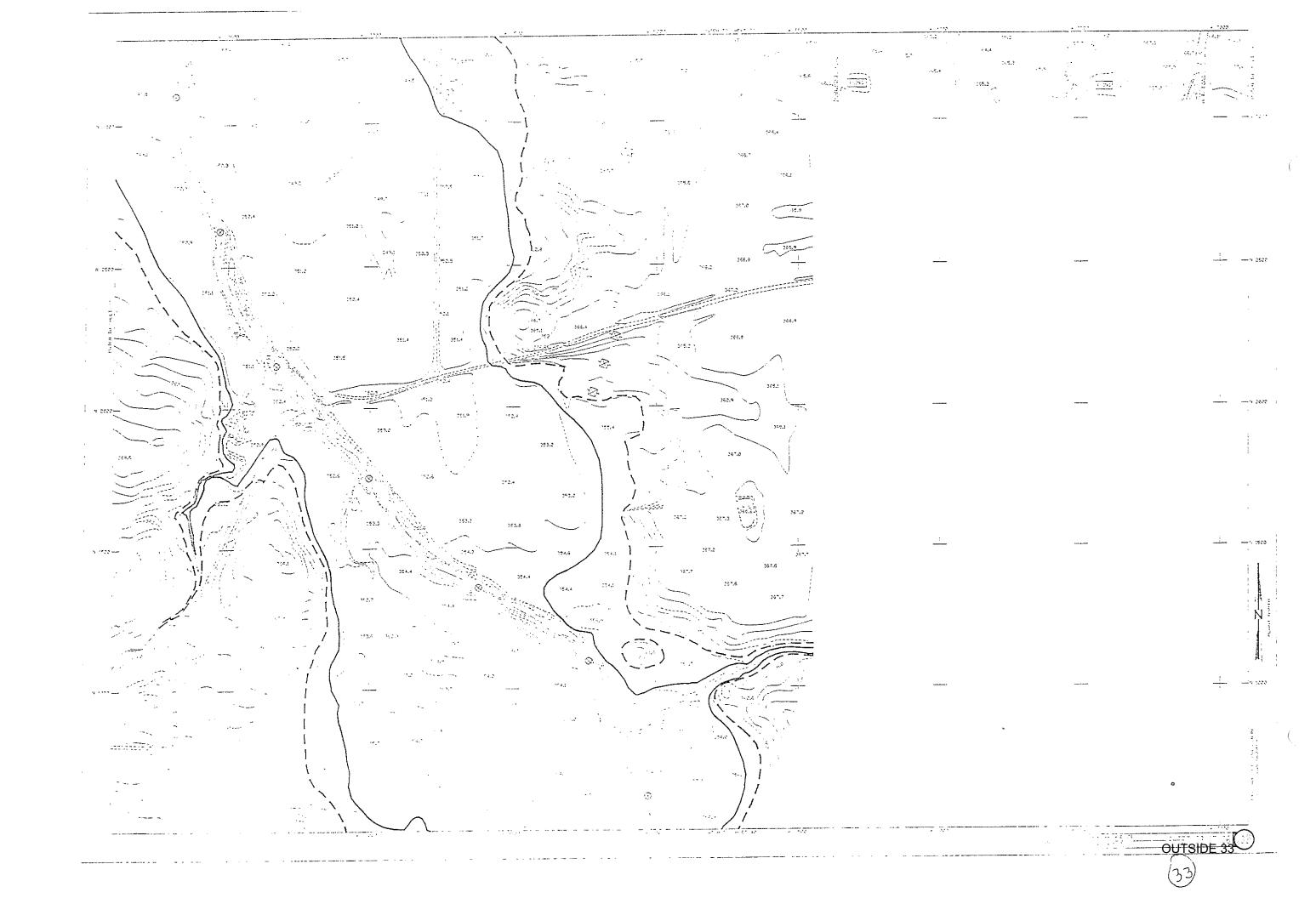


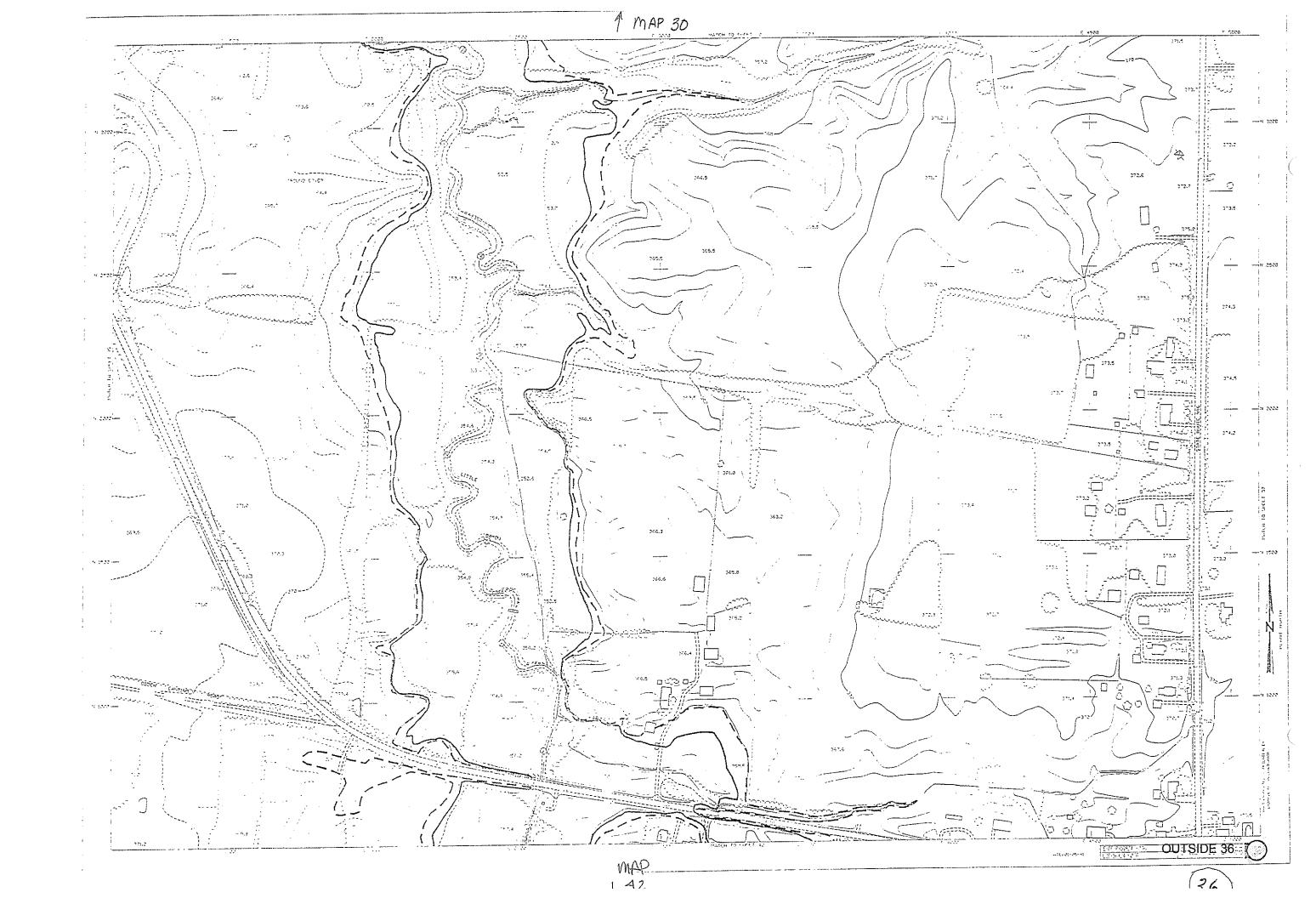











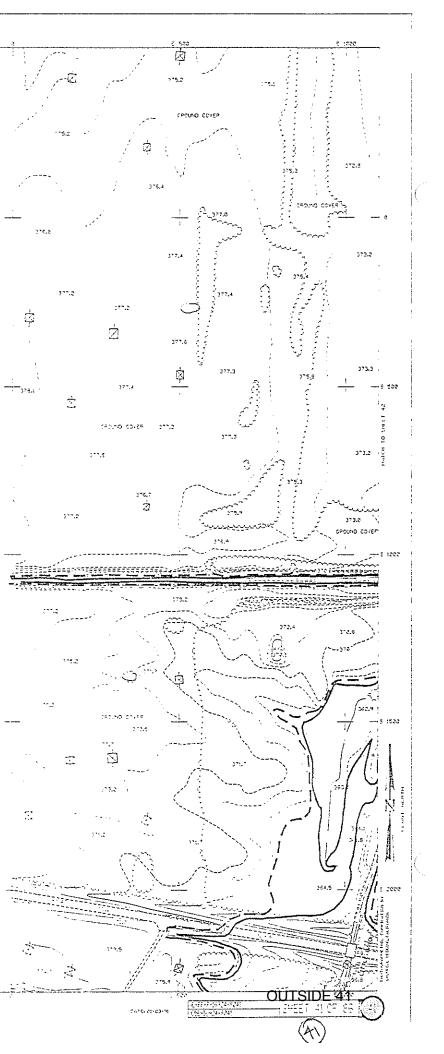


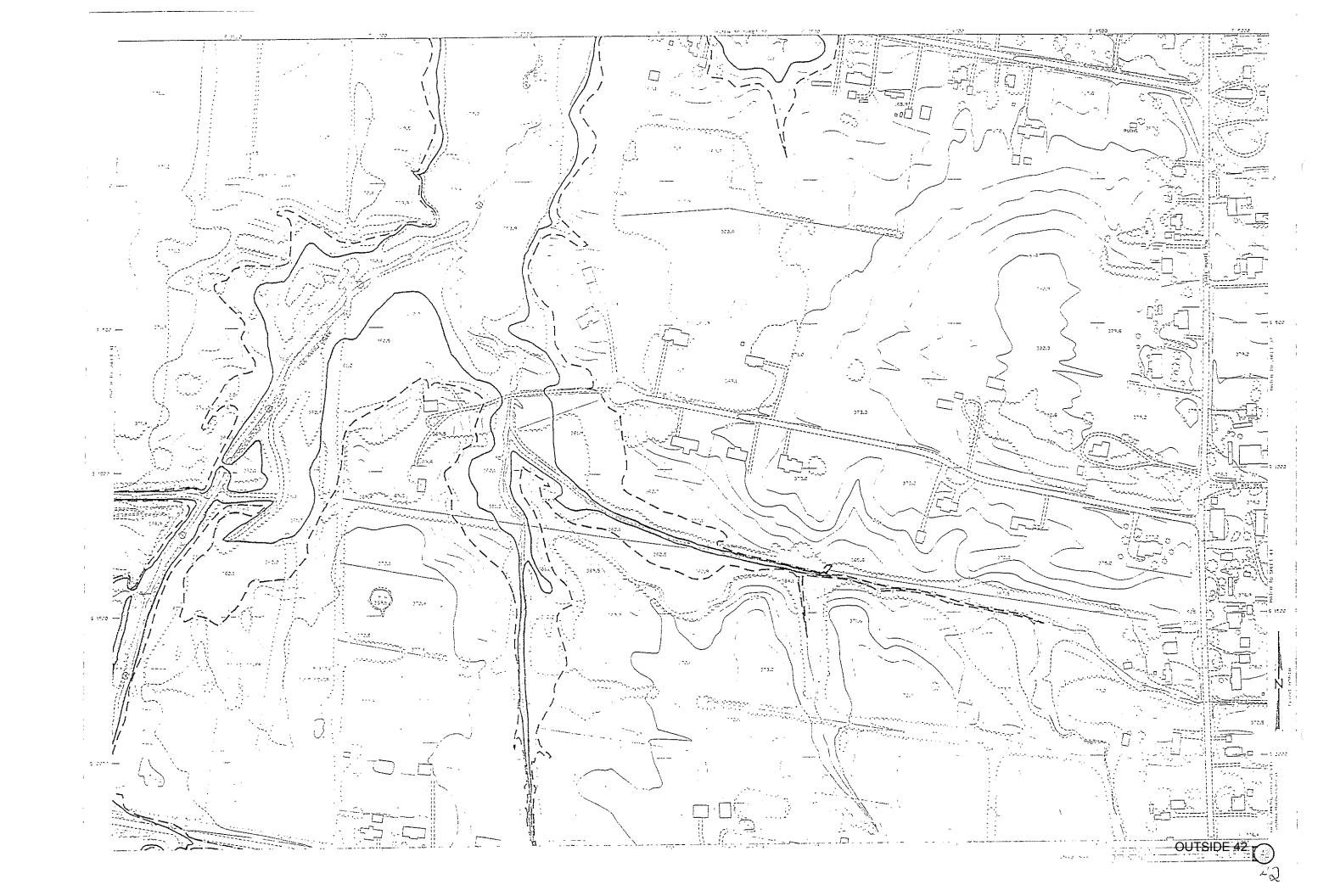


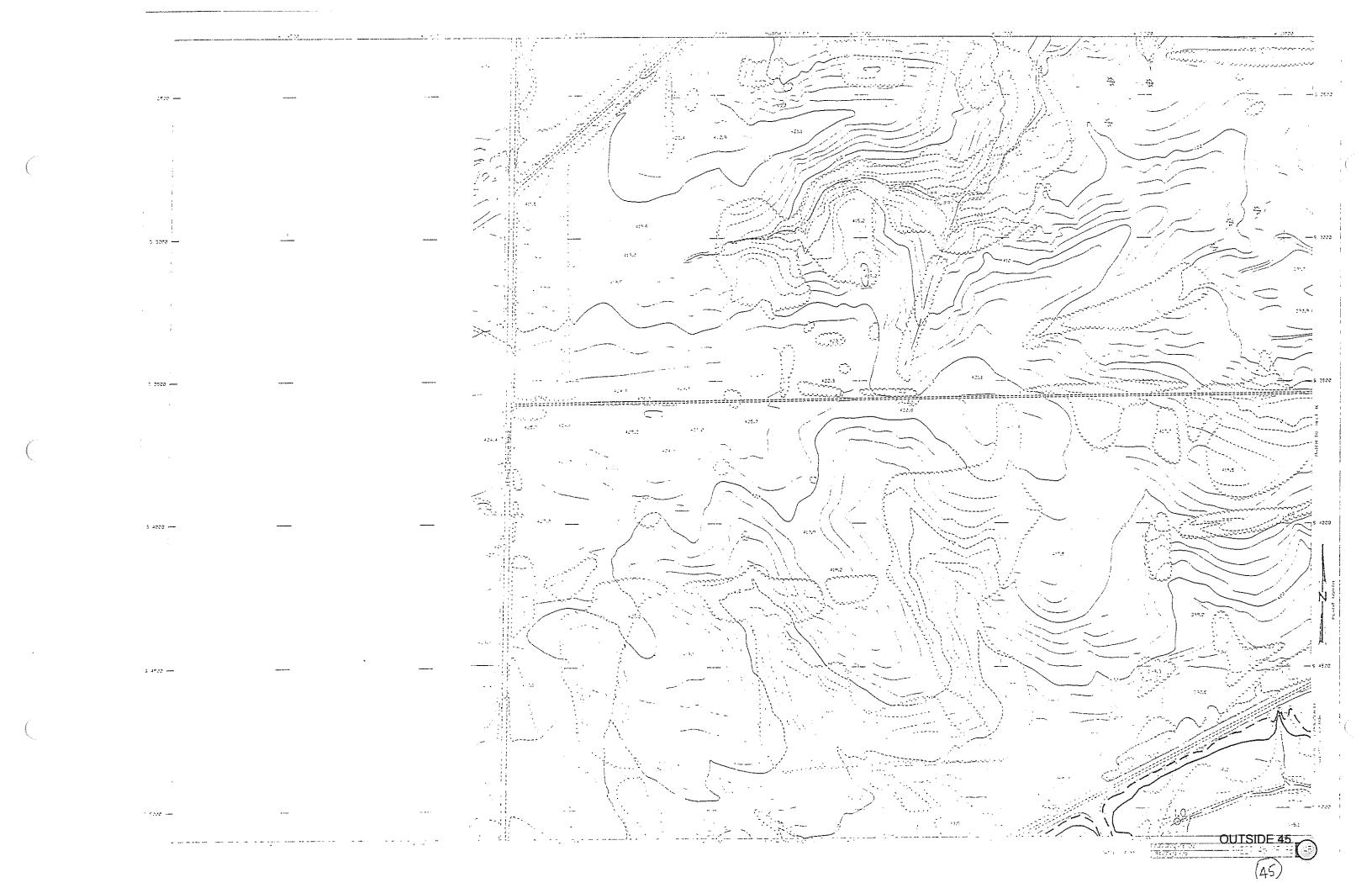


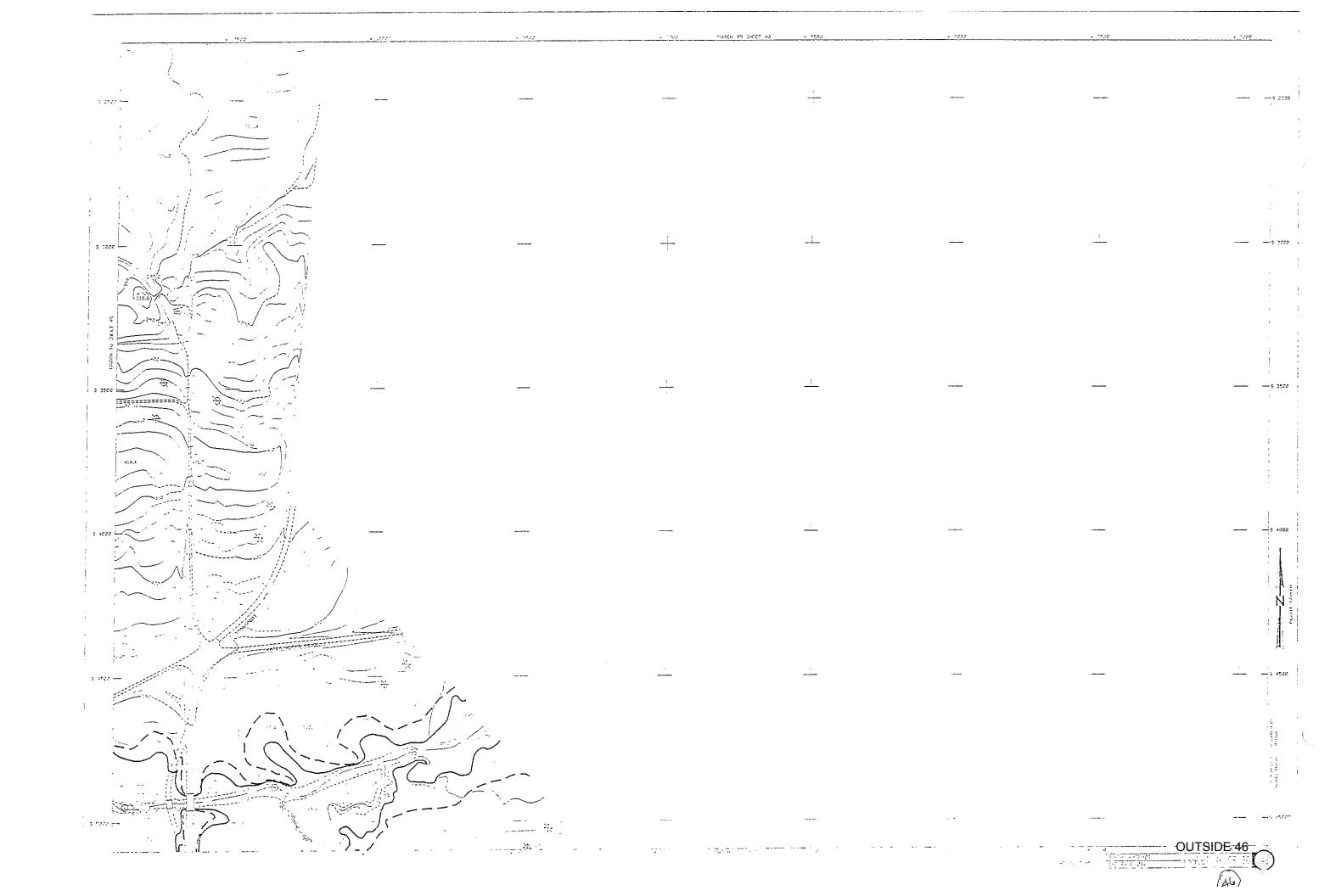




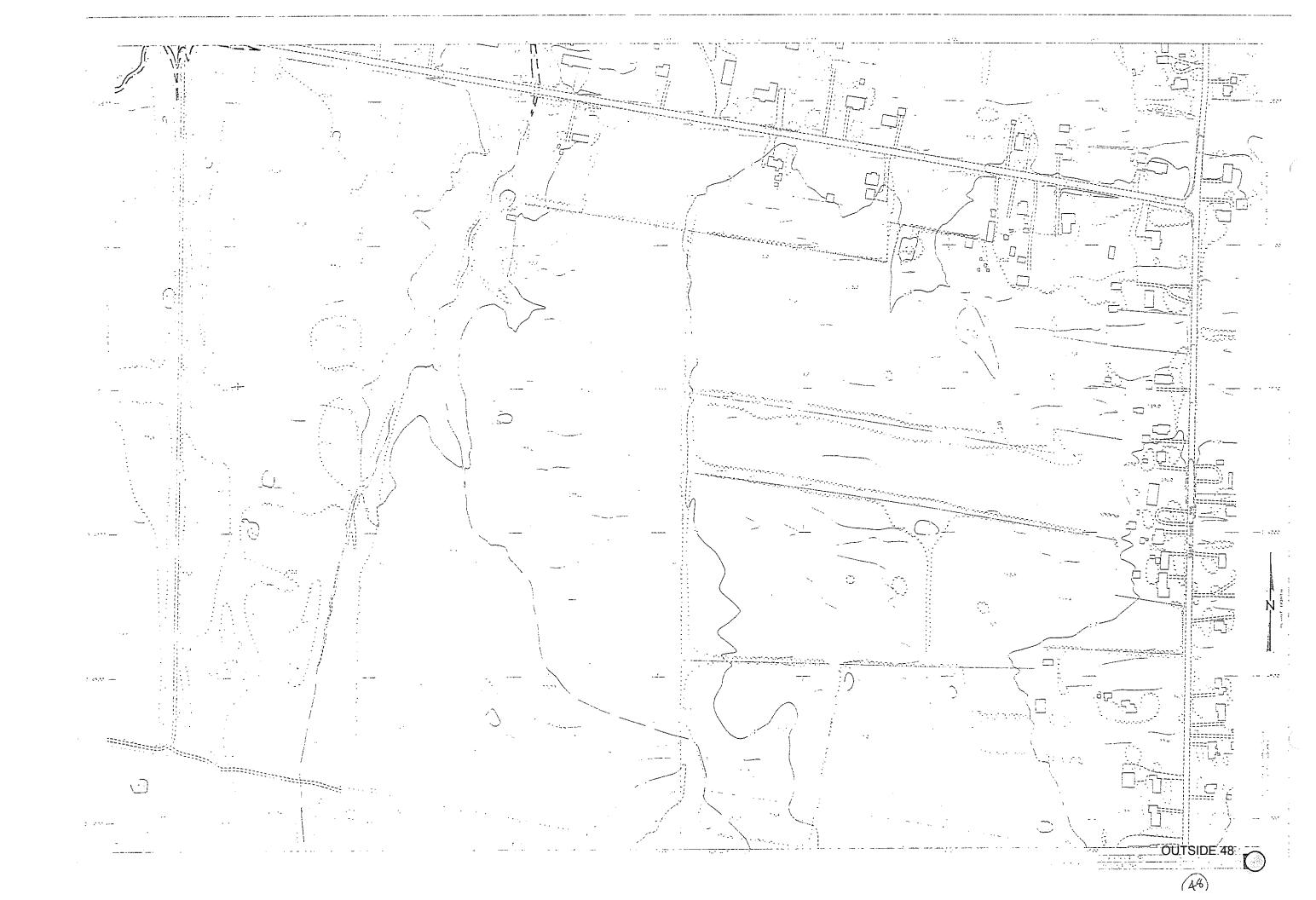


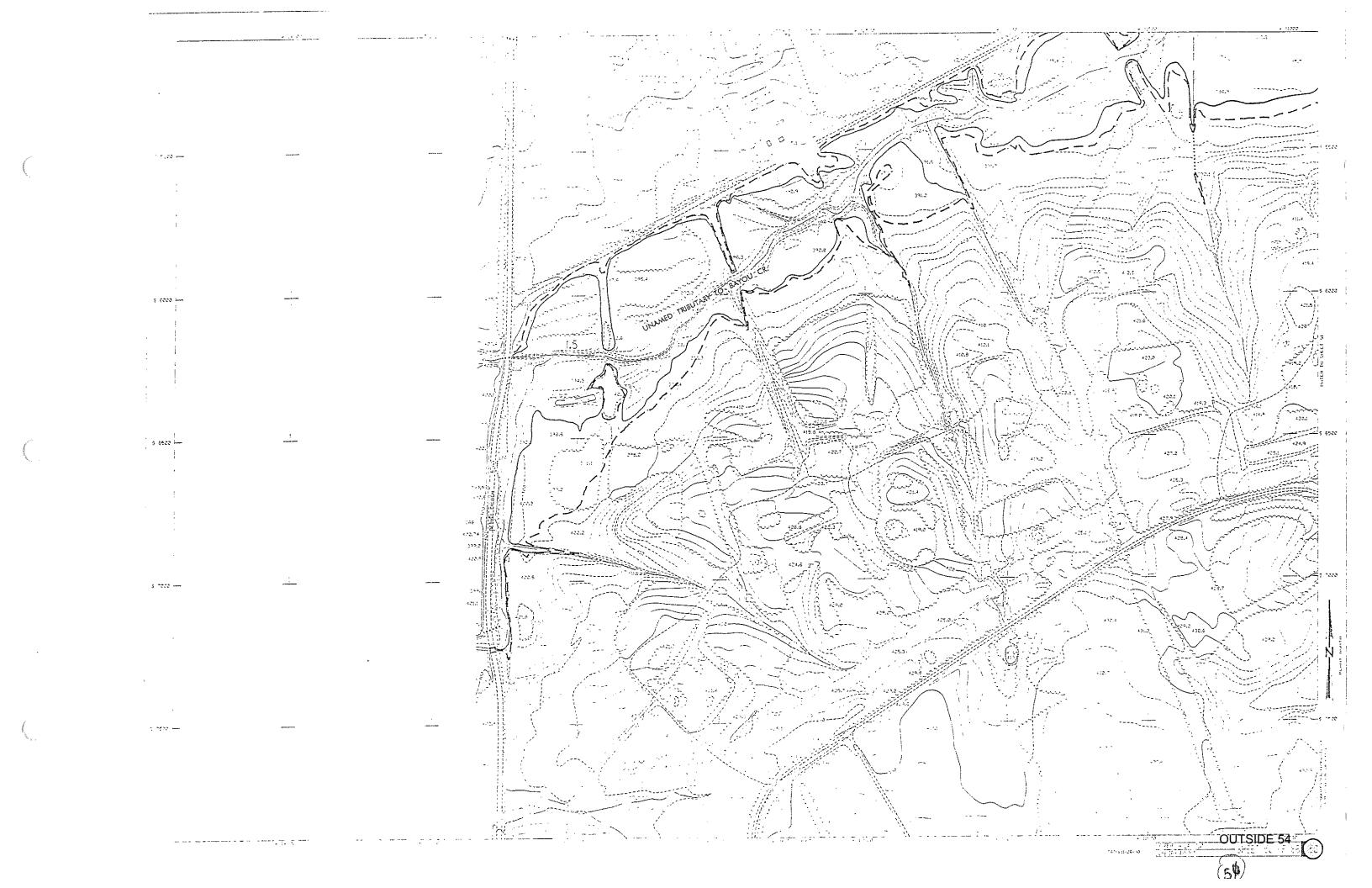








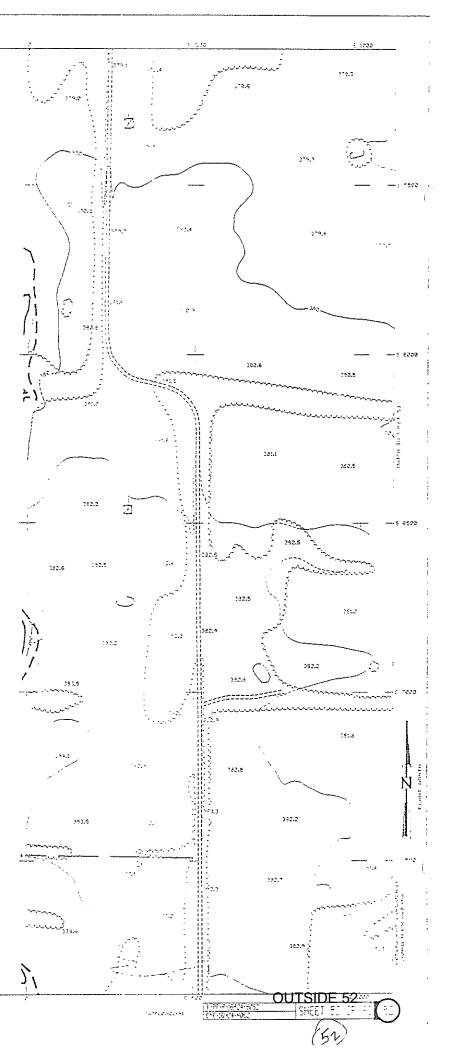


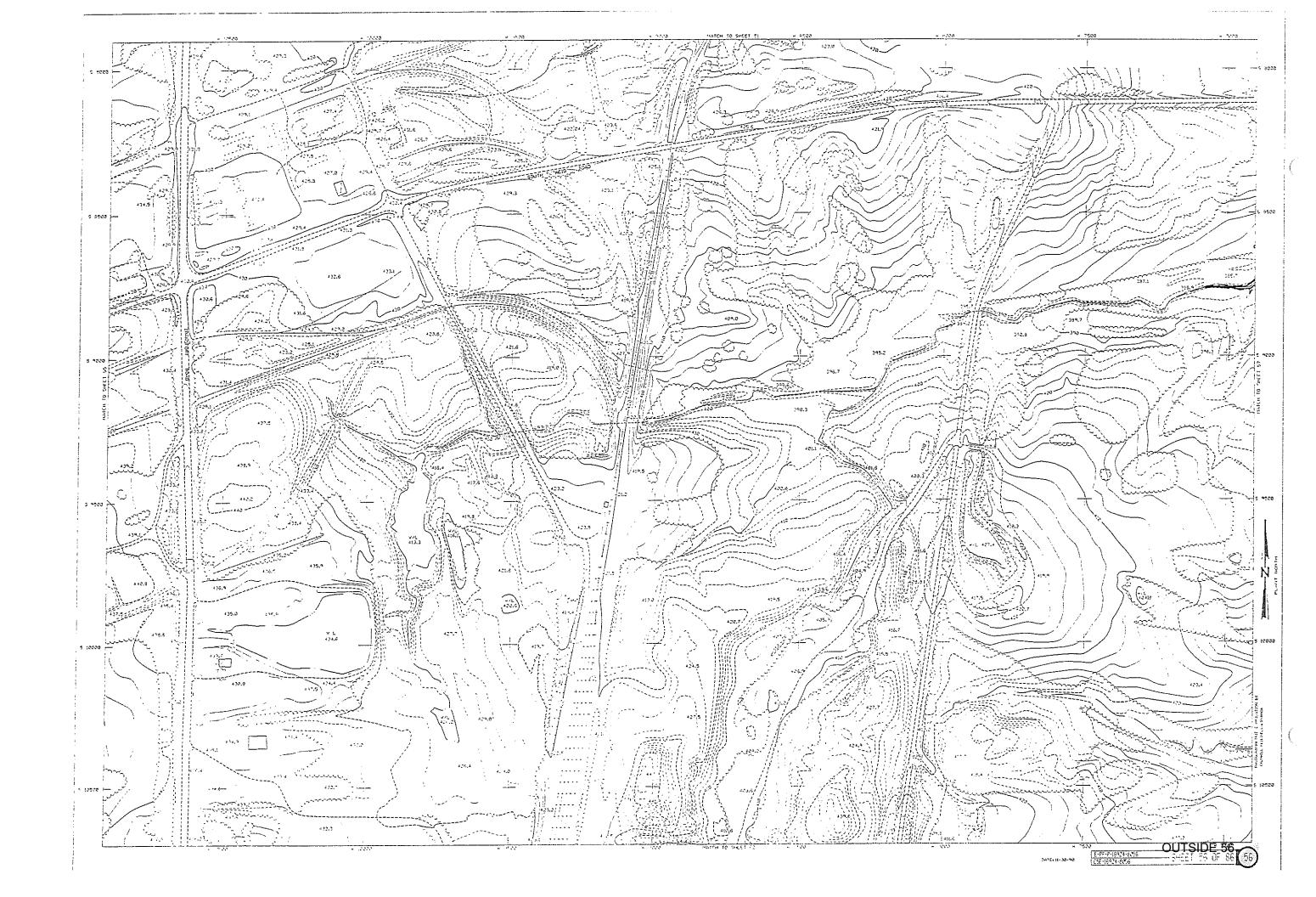






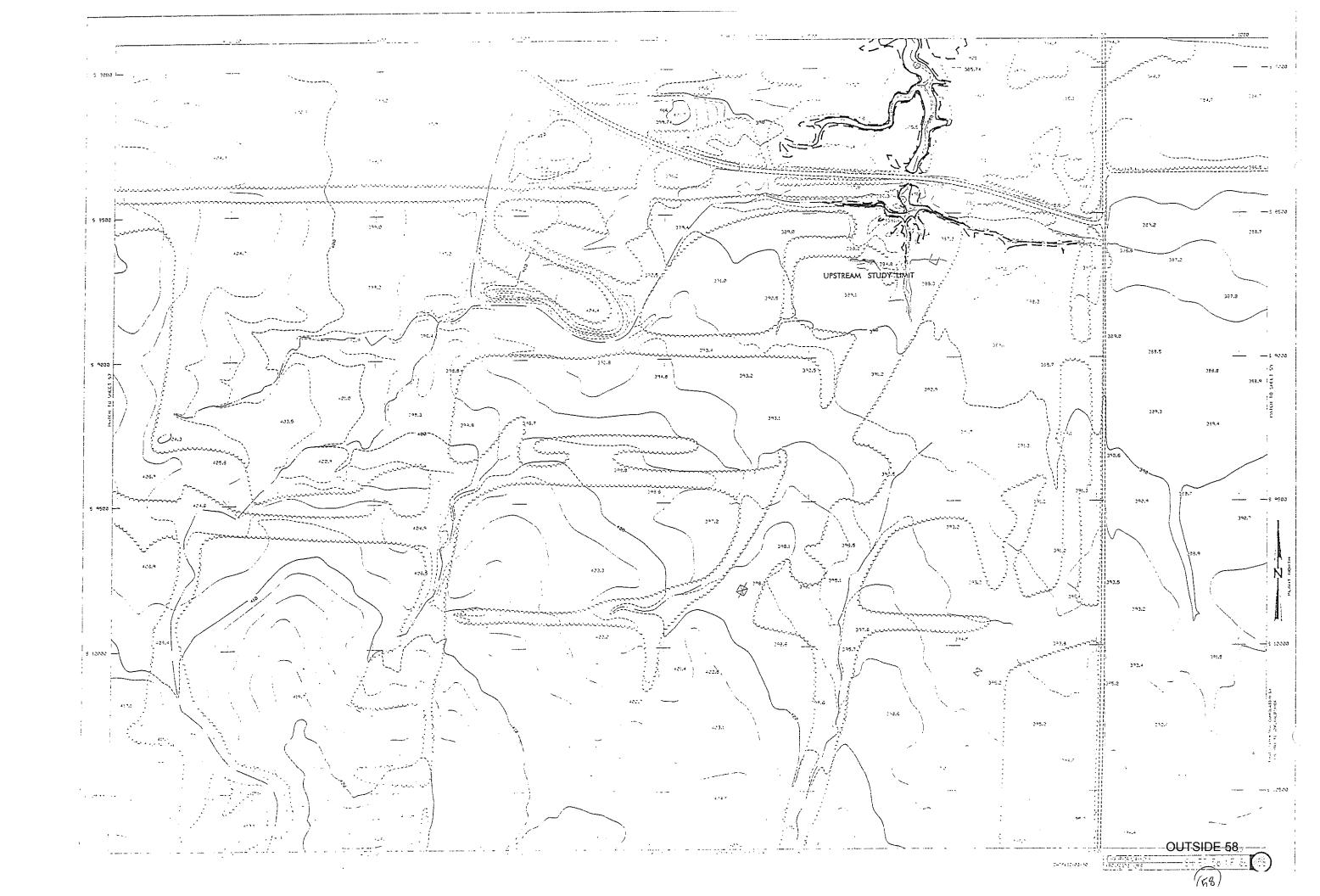
5 5700	aurrai-940	ar 4 mm	 146 ¥ 164	<del>.</del>
a				



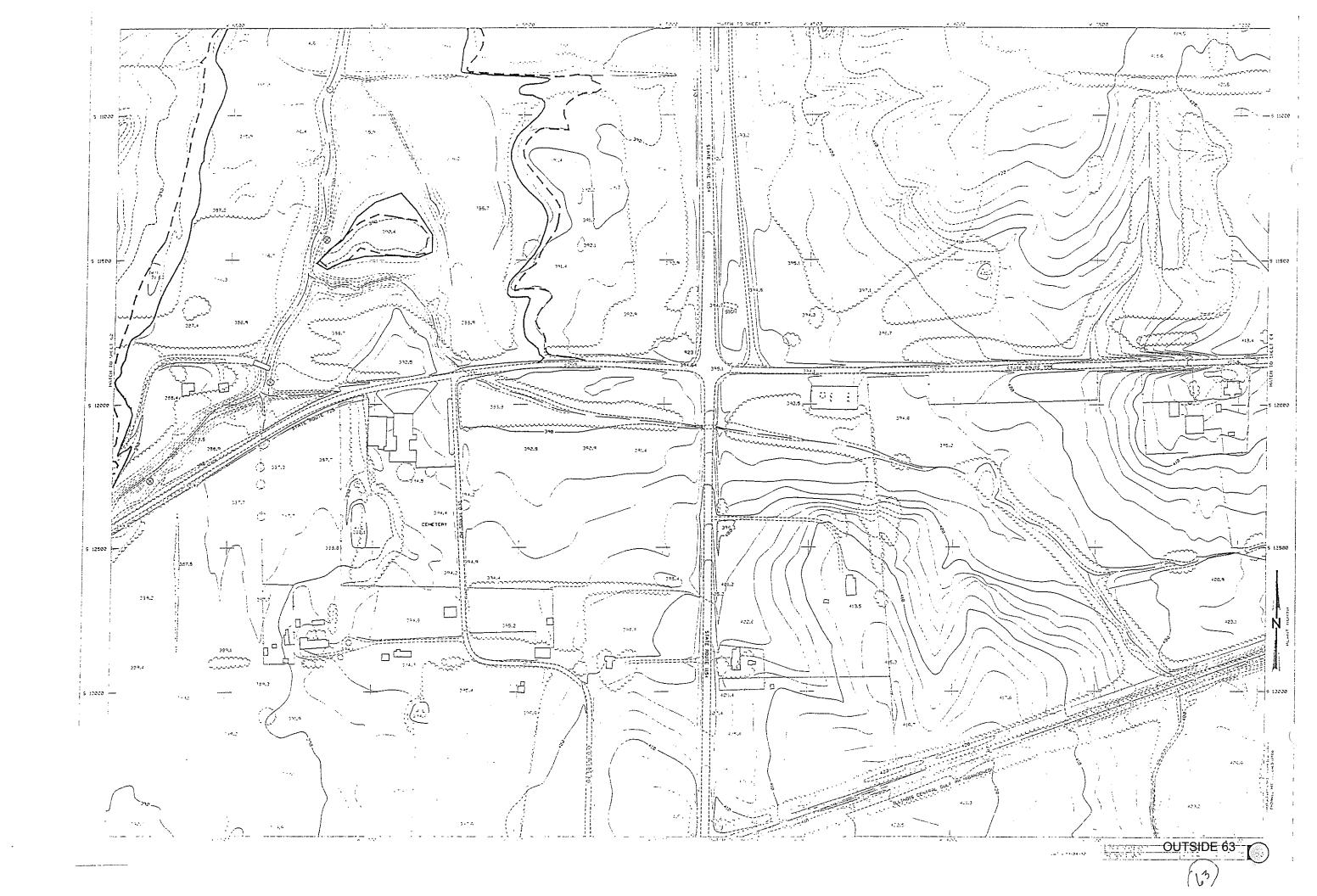








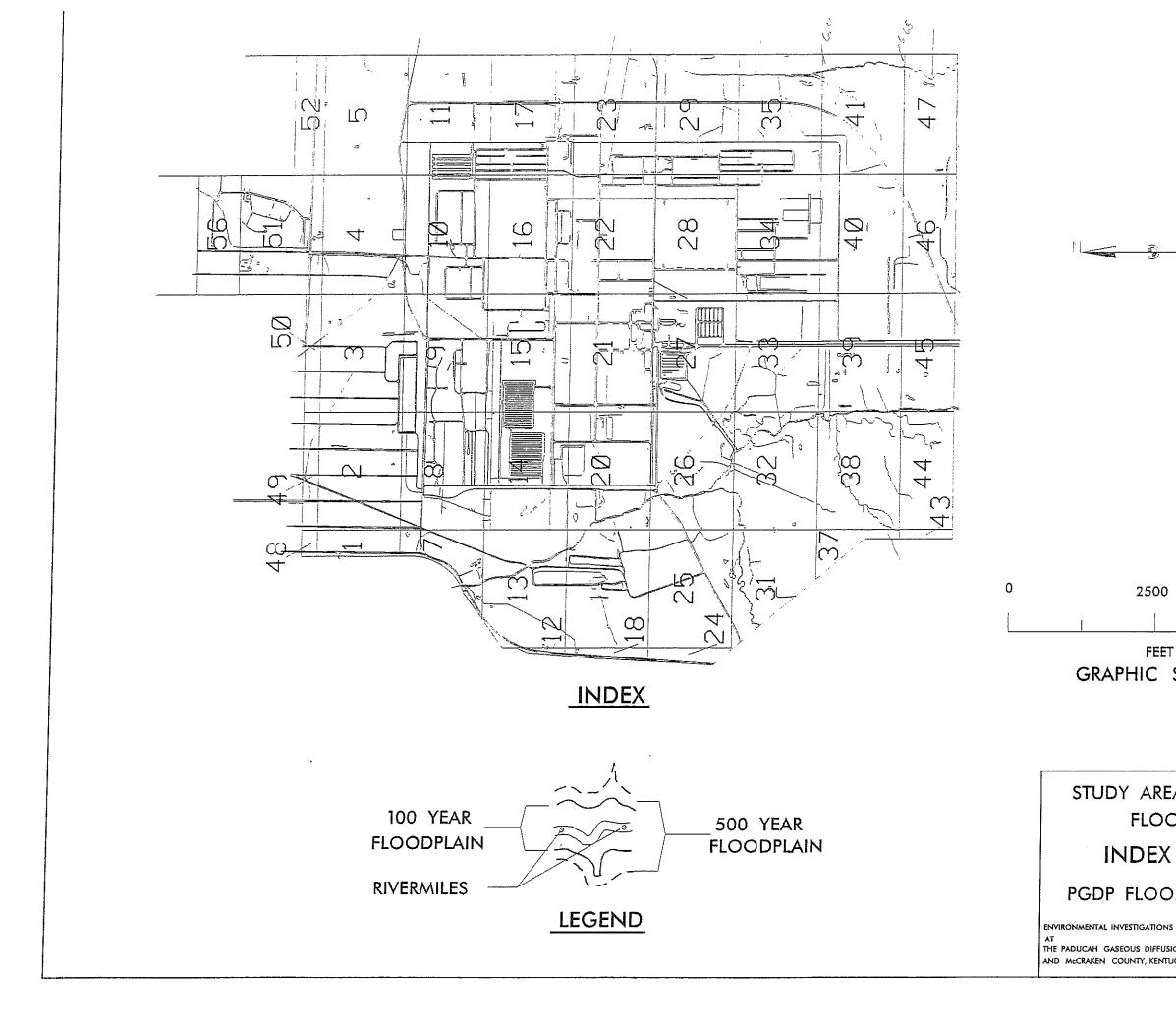




## FLOODPLAIN MAPS INSIDE PLANT AREA

-

.



THE PADUCAH GASEOUS DIFFUSION PLANT AND MCCRAKEN COUNTY, KENTUCKY

DEPARTMENT OF ENERGY OAK RIDGE OPERATIONS PADUCAH SITE OFFICE

## PGDP FLOODPLAIN INVESTIGATION

Prepared for

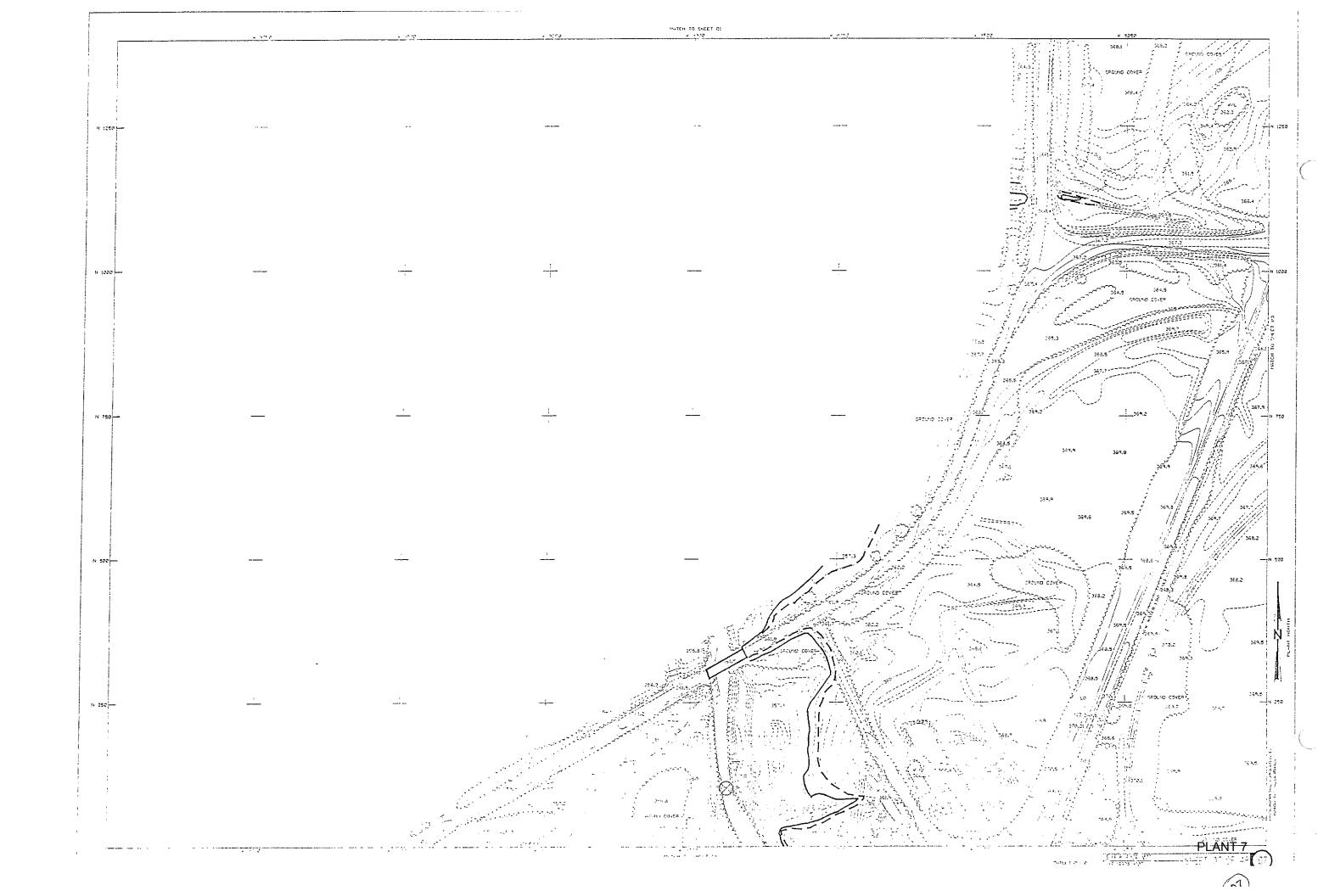
## INDEX AND LEGEND

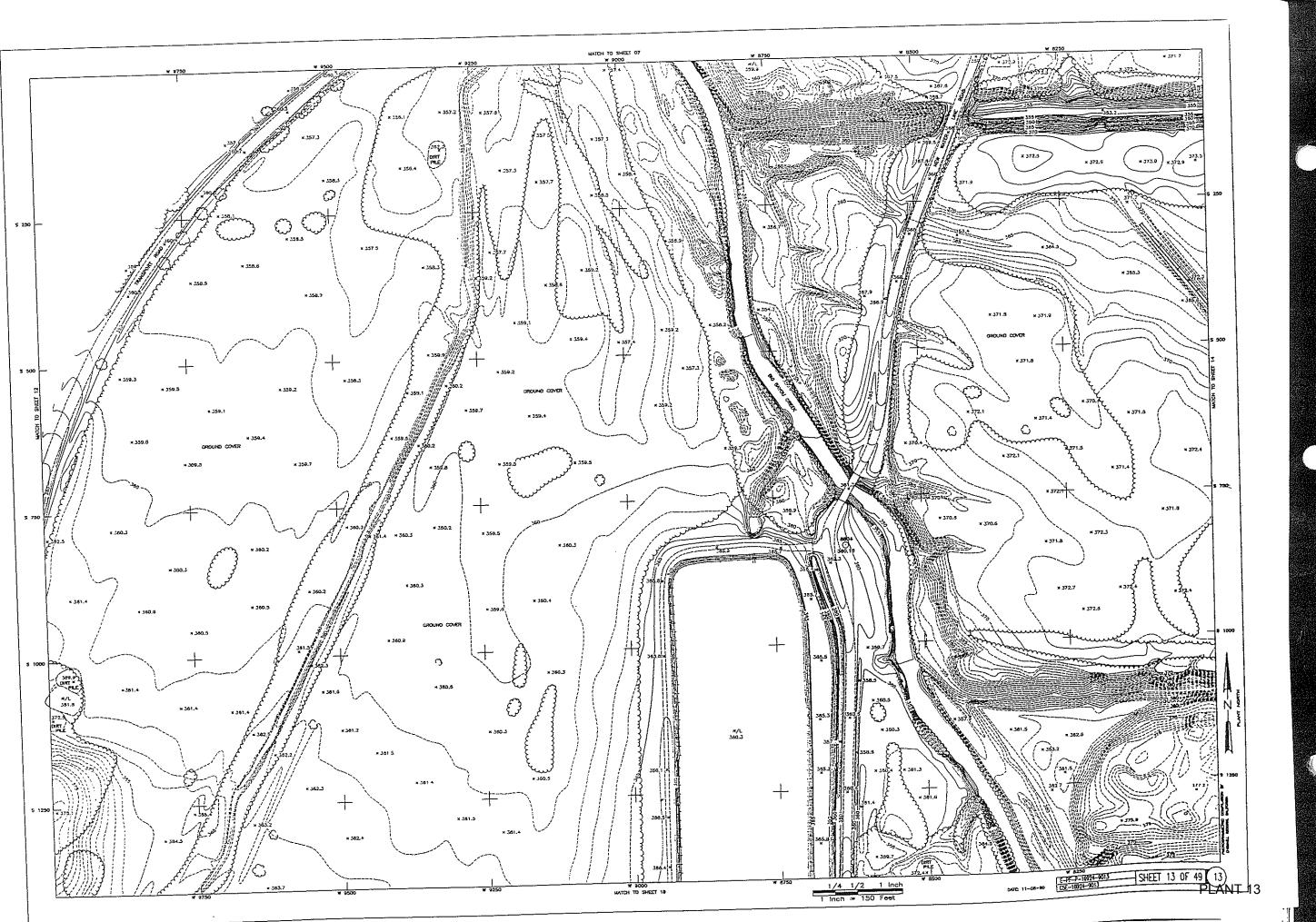
## STUDY AREA INSIDE OF PLANT FLOODPLAIN MAPS



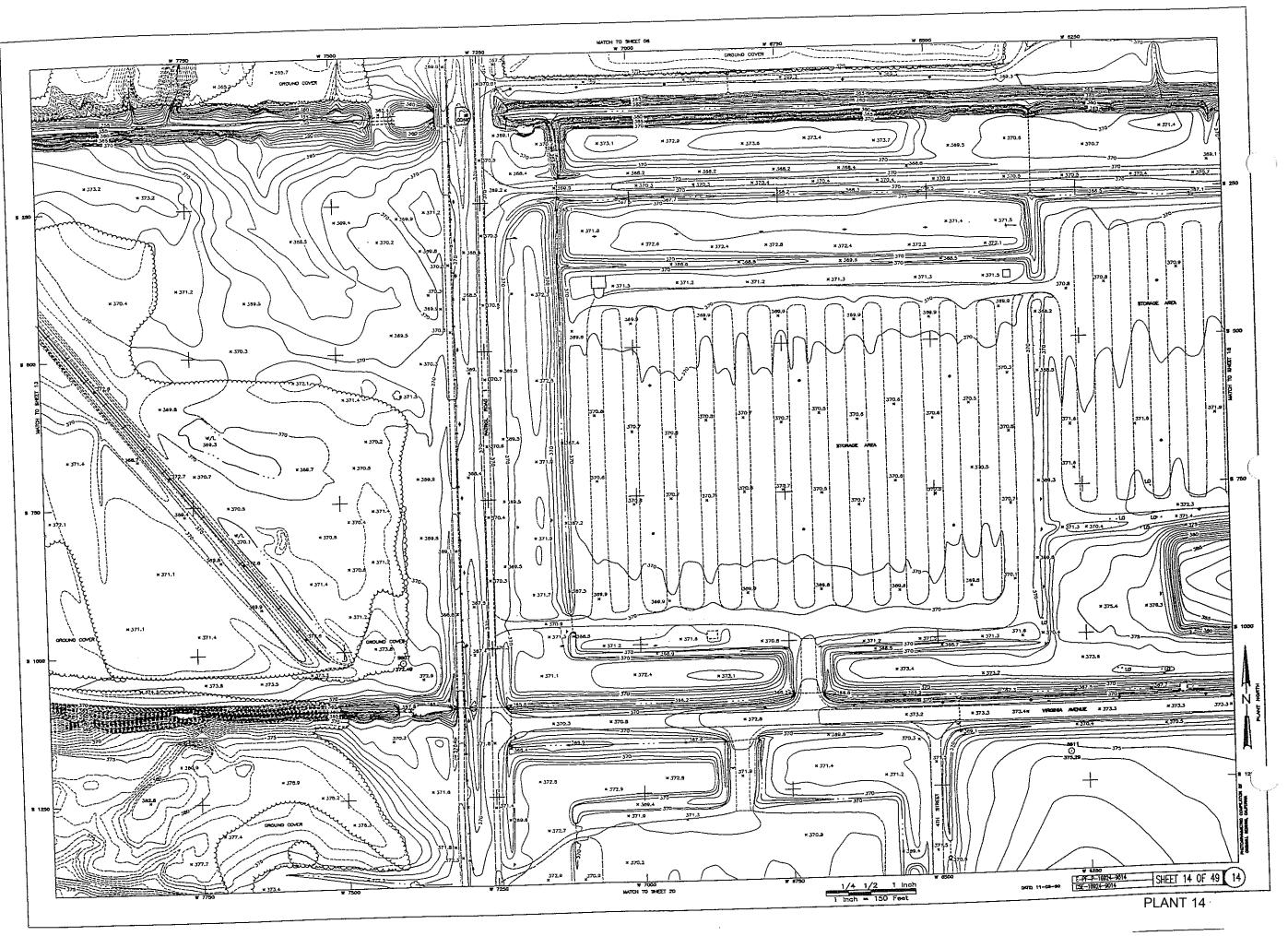


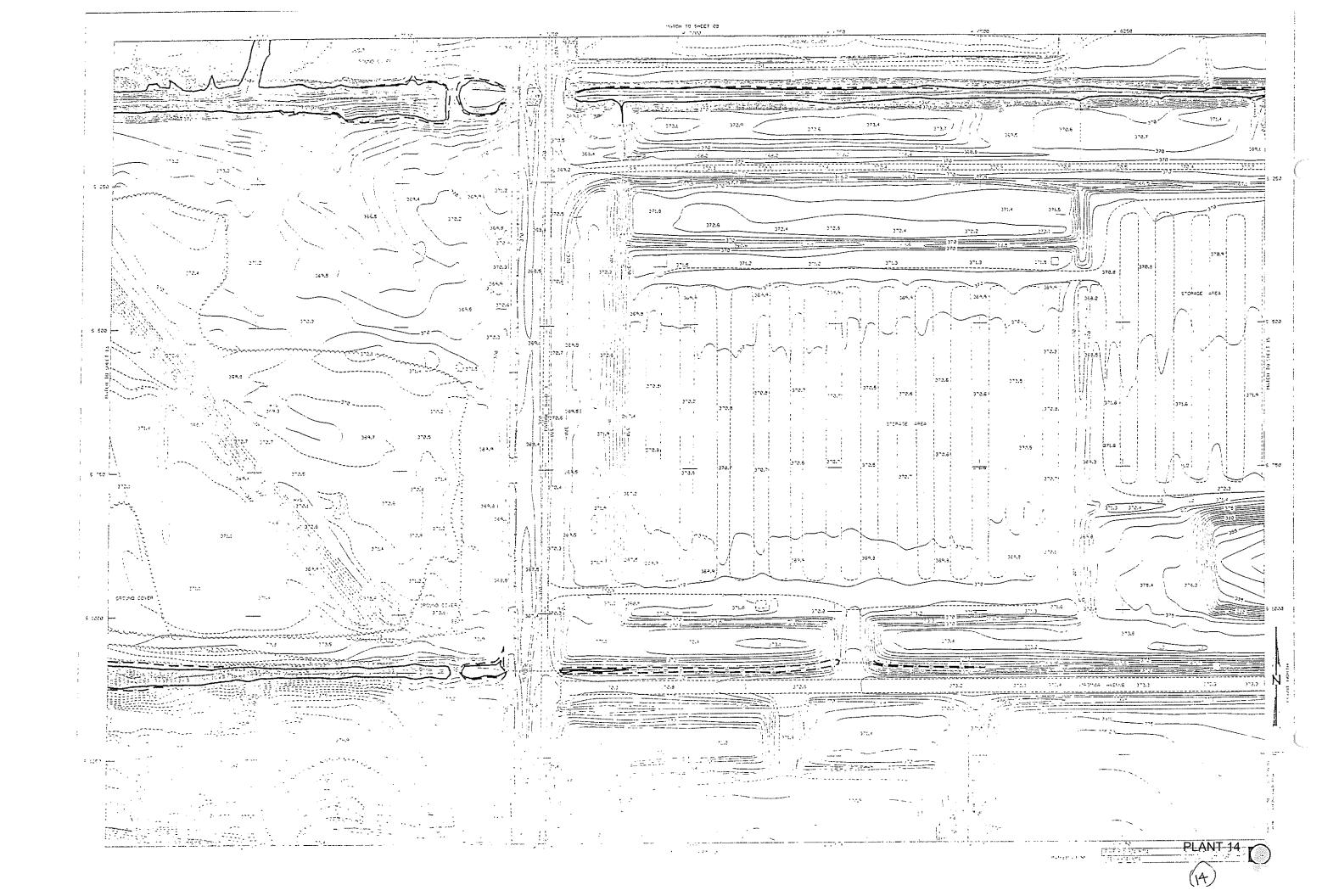




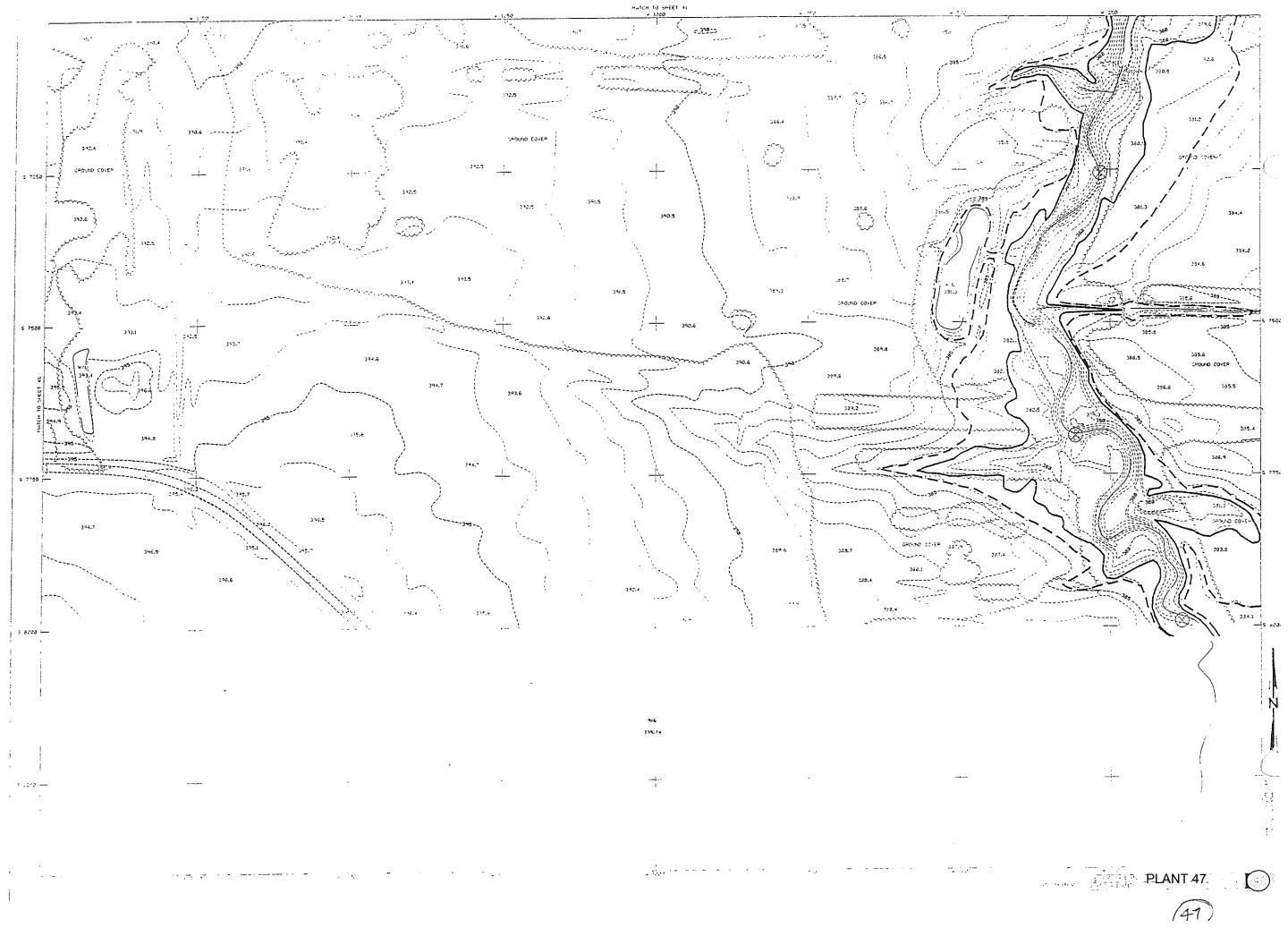


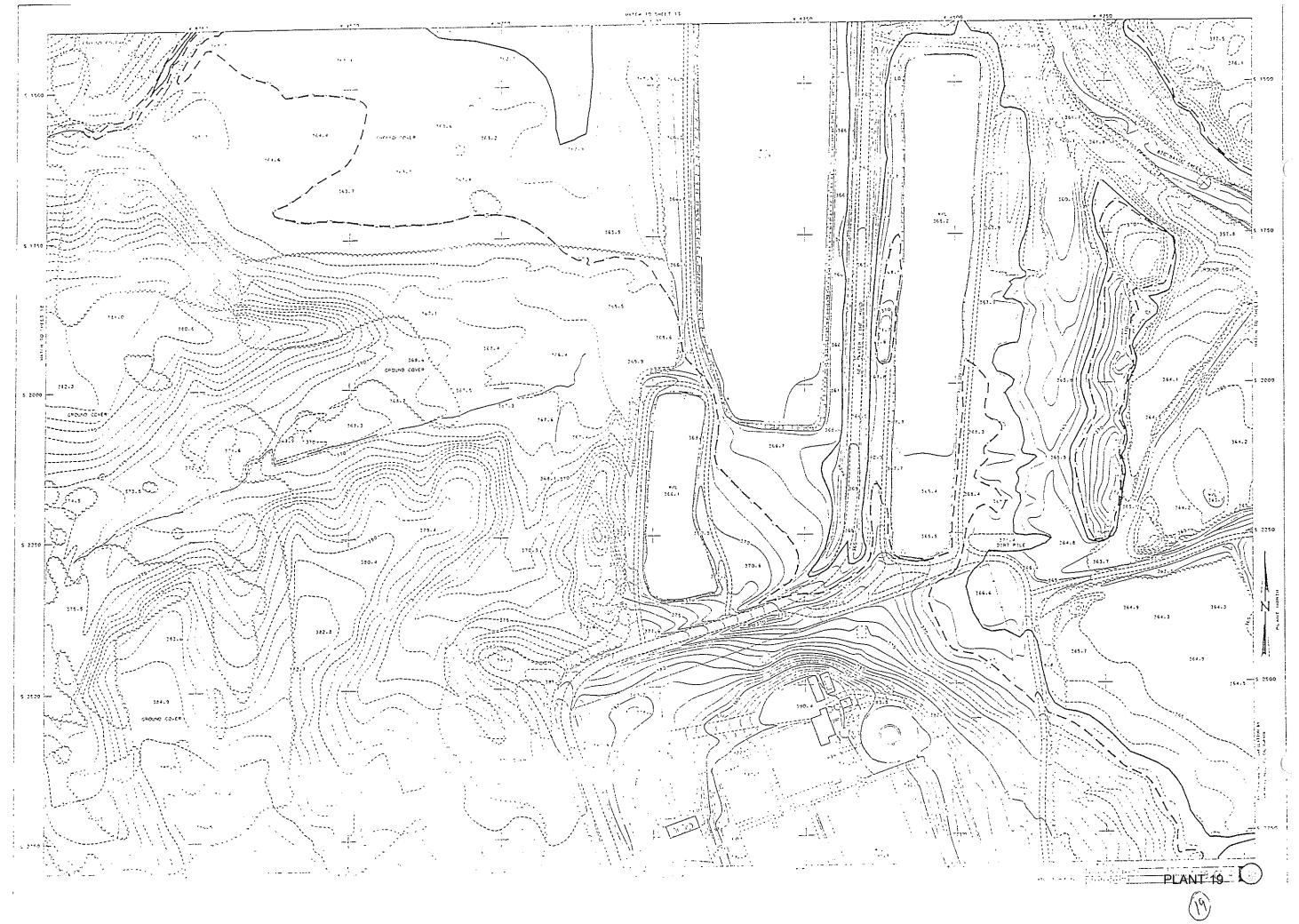








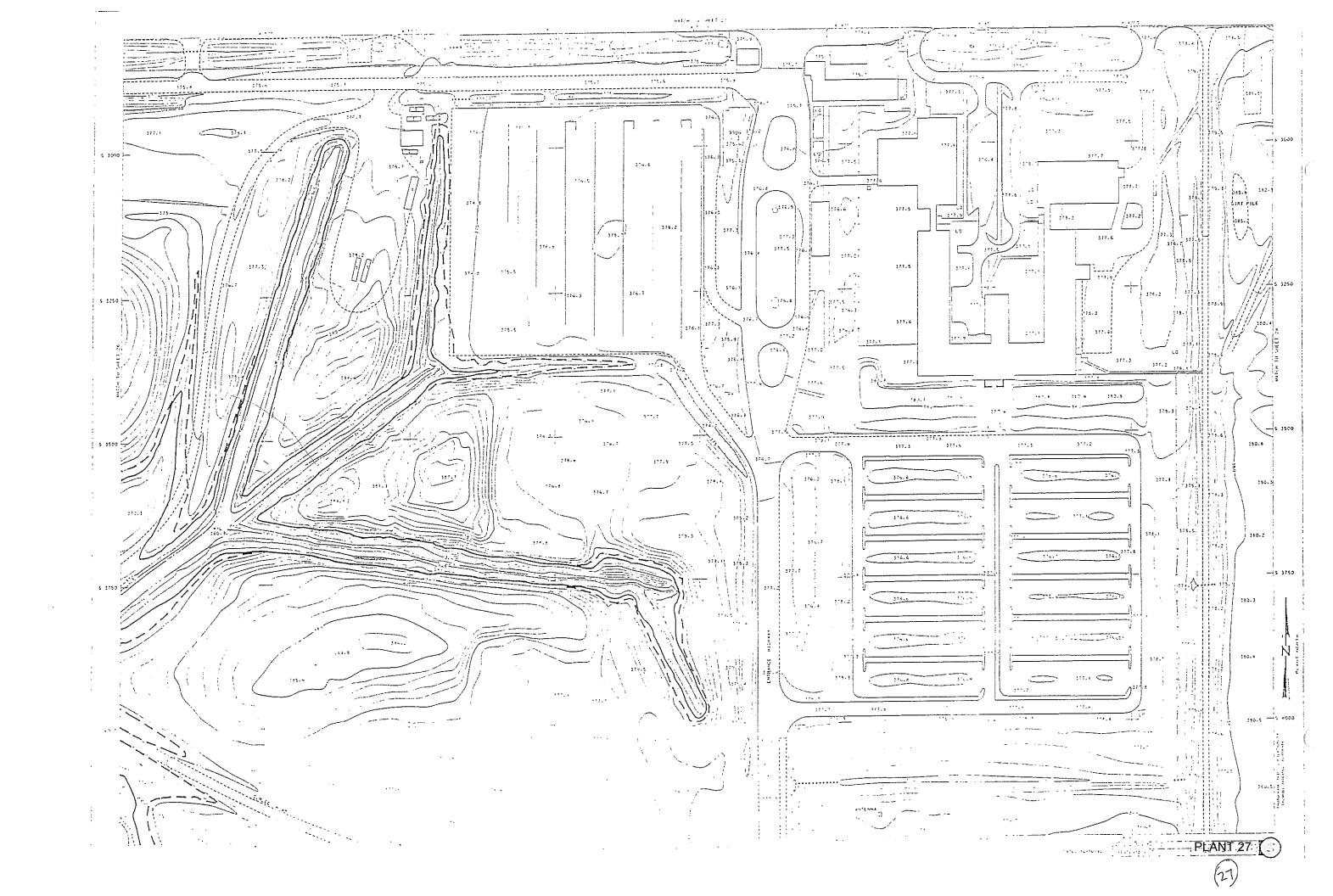














.

