Site Evaluation Report for Rubble Areas at the Paducah Gaseous Diffusion Plant, Paducah, Kentucky



CLEARED FOR PUBLIC RELEASE

Site Evaluation Report for Rubble Areas at the Paducah Gaseous Diffusion Plant, Paducah, Kentucky

Date Issued—November 2009

Prepared for the U.S. DEPARTMENT OF ENERGY Office of Environmental Management

Prepared by
PADUCAH REMEDIATION SERVICES, LLC
managing the
Environmental Remediation Activities at the
Paducah Gaseous Diffusion Plant
under contract DE-AC30-06EW05001

CLEARED FOR PUBLIC RELEASE



PREFACE

This Site Evaluation Report for Rubble Areas at the Paducah Gaseous Diffusion Plant, Paducah, Kentucky, DOE/LX/07-0227&D0, (SER) was prepared following the implementation of the Sampling and Analysis Plan for Rubble Areas at the Paducah Gaseous Diffusion Plant, Paducah, Kentucky, DOE/LX/07-0060&D2 (DOE 2008).

This SER is the fourth of four to address soil and rubble area areas in the vicinity of the Paducah Gaseous Diffusion Plant, as identified in the Notification Letter submitted to U.S. Environmental Protection Agency and Kentucky Department for Environmental Protection, dated February 16, 2007. This SER addresses surveying of rubble areas located in the vicinity of the Paducah Gaseous Diffusion Plant and in the Ballard County Wildlife Management Area. It was developed in accordance with the requirement in Section IX of the Federal Facility Agreement for submittal of an integrated removal/remedial Site Evaluation and Solid Waste Management Unit Assessment Report.



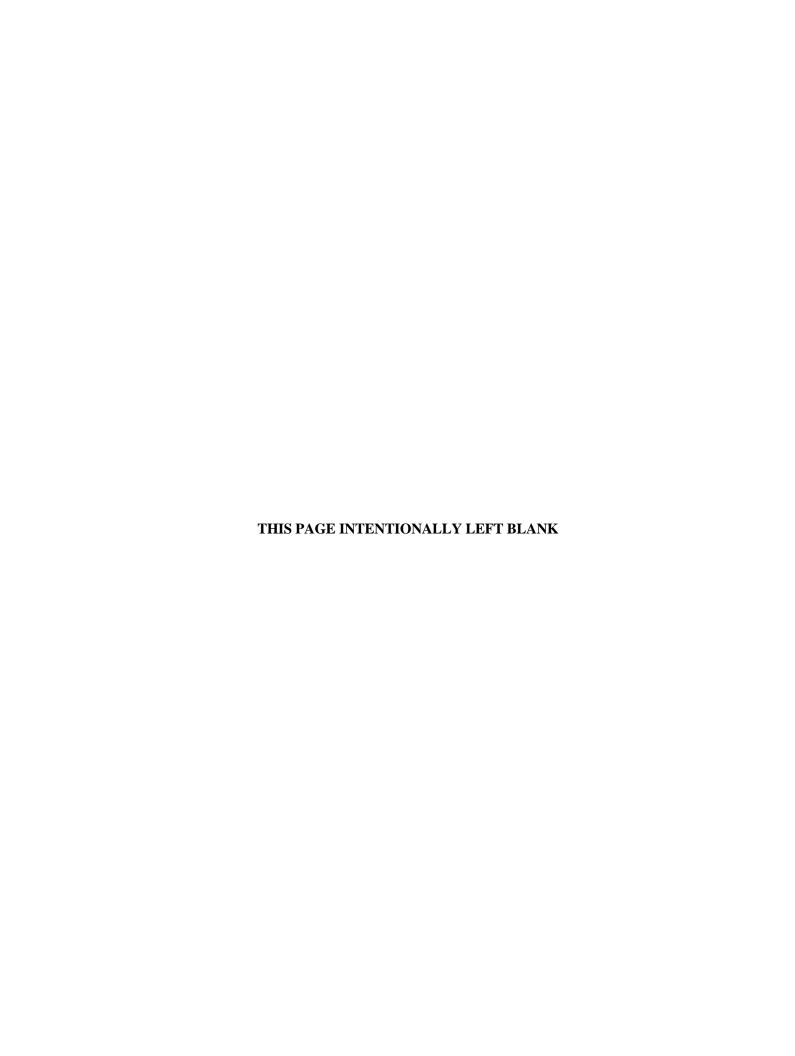
CONTENTS

PREFACE	iii
FIGURES	vii
TABLES	vii
ACRONYMS	ix
EXECUTIVE SUMMARY	xi
1. INTRODUCTION	3 3
2. AREA DESCRIPTION 2.1 RUBBLE AREAS	
3. FIELD SURVEYING AND SAMPLING APPROACH. 3.1 APPROACH. 3.1.1 Evaluation of Rubble not on DOE Property. 3.1.2 Evaluation of Rubble Serving a Beneficial Function on and off DOE Property. 3.1.3 Surveys. 3.1.4 Sampling. 3.1.5 Survey and Sampling Implementation Techniques. 3.2 FIELD QUALITY CONTROL SAMPLES. 3.2.1 Deviations from the SAP.	
4. DISCUSSION AND RESULTS	13
5. CONCLUSIONS	20
6. RECOMMENDATIONS	21
7. REFERENCES	23
APPENDIX A: COMPLETED RUBBLE PILE SAP FIELD CHECKLISTS	A-1
APPENDIX B: (CD) FIXED AND FIELD LABORATORY RESULTS	B-1
APPENDIX C: SOLID WASTE MANAGEMENT UNIT ASSESSMENT REPORT	C-1



FIGURES

1.	Newly Identified Rubble Area Locations	2
2.	Sampling Approach for Newly Identified PGDP Rubble Areas	8
	Conceptual Site Model for Soil Piles	
	1	
	TABLES	
	TABLES	
1.	WAG 17 AOC Categories	4
2.	Rubble Areas	9
3.	Fixed Laboratory Analyses for Soil Sampling	
	Rubble Pile GPS Coordinates	



ACRONYMS

AOC area of concern

ASTM American Society for Testing and Materials

BWMA Ballard Wildlife Management Area

CERCLA Comprehensive Environmental Response, Compensation, and Liability Act

CFR Code of Federal Regulations
CRDL contract required detection limit

CSM conceptual site model DOE U.S. Department of Energy

EPA U.S. Environmental Protection Agency

FFA Federal Facility Agreement GPS global positioning system

ICP-MS Inductively Coupled Plasma-Mass Spectrometry
KDEP Kentucky Department for Environmental Protection

NCP National Contingency Plan PCB polychlorinated biphenyl

PGDP Paducah Gaseous Diffusion Plant
PPPO Portsmouth/Paducah Project Office
PRS Paducah Remediation Services, LLC

QC quality control

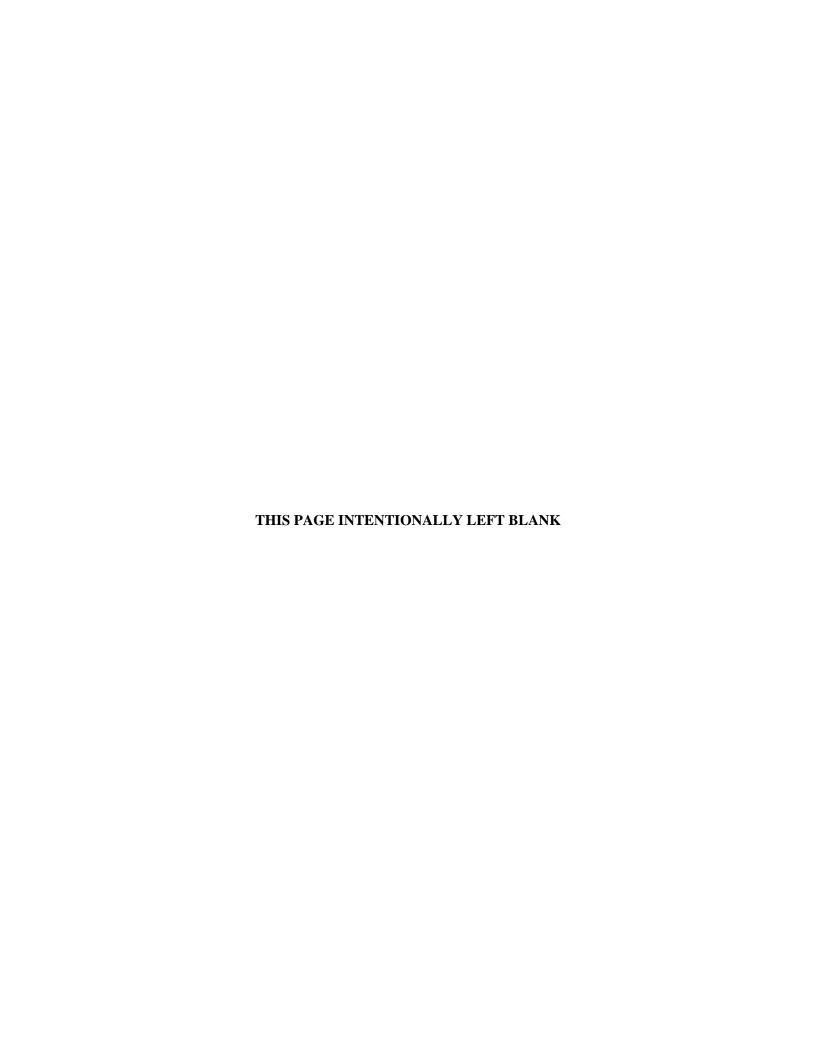
RCRA Resource Conservation and Recovery Act

RFI RCRA Facility Investigation SAP Sampling and Analysis Plan SER Site Evaluation Report SWMU solid waste management unit TVA Tennessee Valley Authority

WAG waste area group

WKWMA West Kentucky Wildlife Management Area

XRF X-ray fluorescence



EXECUTIVE SUMMARY

This Site Evaluation Report (SER) presents the results of the comprehensive surveying effort completed for Rubble Areas within the vicinity of the Paducah Gaseous Diffusion Plant (PGDP) and Ballard County Wildlife Management Area. Surveys were completed in accordance with the following agency-approved secondary document: *Sampling and Analysis Plan for Rubble Areas at the Paducah Gaseous Diffusion Plant, Paducah, Kentucky*, DOE/LX/07-0060&D2 (SAP) (DOE 2008).

Initial field reconnaissance, field radioactivity measurements, and limited surveying at the Rubble Areas were completed in December 2006. Results of these efforts showed no radioactivity exceeding twice background (background is considered approximately 7,000 counts per minute) with the exception of rubble area KY-19. There were 29 newly identified areas noted in the February 2007 notification letter that are addressed in this SER. The field investigation was conducted between February and March 2009.

PROJECT OBJECTIVES

The study was designed to obtain sufficient data of known quality to support the following objectives:

- Determine if contamination from PGDP is present in the rubble and/or the soils contacting rubble.
- If contamination is present, define the nature and extent of contamination to determine if future action is necessary.


INVESTIGATION SUMMARY

The following provides a summary of the information collected for the Rubble Areas. The Rubble Areas SAP specified the collection of this data.

- The location of the rubble areas [on or off U. S. Department of Energy (DOE) property].
- Current use of the rubble areas.
- Institutional knowledge about the origin of rubble area material.
- Visual inspection of the rubble areas.
- Radiation screening of the rubble areas and soils if required.
- Chemical characterization of soils if required.

INVESTIGATION FINDINGS

Results obtained from the 29 areas indicate that much of the rubble is being used for an intended purpose such as erosion control or pond bank stabilization (See SAP for Rubble Areas, Appendix C). There is no visual evidence of where the material originated, no visual evidence of contamination, and no radiological readings above twice background except for KY-19 used for bank stabilization and noted to have fixed radiological contamination previously identified in the SAP as "unfiltered 200 counts per minute; fixed contamination." KY-19 includes an area of approximately 80 ft by 20 ft and includes one concrete slab and a 6 ft long, 1 inch metal pipe with fixed radiological contamination. As a result of this investigation, no rubble areas are recommended for removal; therefore, as noted in the SAP, no soil samples are required. It should be noted that soil samples were collected from beneath those rubble areas agreed to be removed as a maintenance action (areas KY-18, KY-23, AE, BH, and BX) and the results indicate constituents at or near background levels. On another note, drums were identified off DOE property at KY-24 that appeared to contain "Formula 480 Liquid Clay Concrete" and "Quaker State Motor Oil."



1. INTRODUCTION

1.1 PROJECT SCOPE

This Site Evaluation Report (SER) has been developed in accordance with the requirement in Section IX of the Paducah Gaseous Diffusion Plant (PGDP) Federal Facility Agreement (FFA) (EPA 1998) for the submittal of an integrated removal/remedial SER/Solid Waste Management Unit (SWMU) Assessment Report. The report is organized as follows:

- Project Scope, Objectives, and Background
- Area Description
- Field Surveying and Sampling Approach
- Quality Assurance/Quality Control (QC)
- Discussion and Results
- Conclusions
- Recommendations

On November 2, 2006, Paducah Remediation Services, LLC, (PRS) radiological control technicians observed and surveyed a series of soil piles on the U. S. Department of Energy (DOE) Reservation. DOE notified the U. S. Department of Environmental Protection (EPA), the Kentucky Department for Environmental Protection (KDEP), and the Kentucky Department of Wildlife Management. Following notification, KDEP identified additional rubble areas. DOE also began additional surveys to identify any other soil and rubble areas. Fifty-one rubble areas were identified. Twenty-two rubble areas previously were investigated under the Waste Area Group (WAG) 17 Resource Conservation and Recovery Act (RCRA) Facility Investigation (RFI), and 29 areas newly identified by KDEP and DOE were determined to require additional investigation (Figure 1).

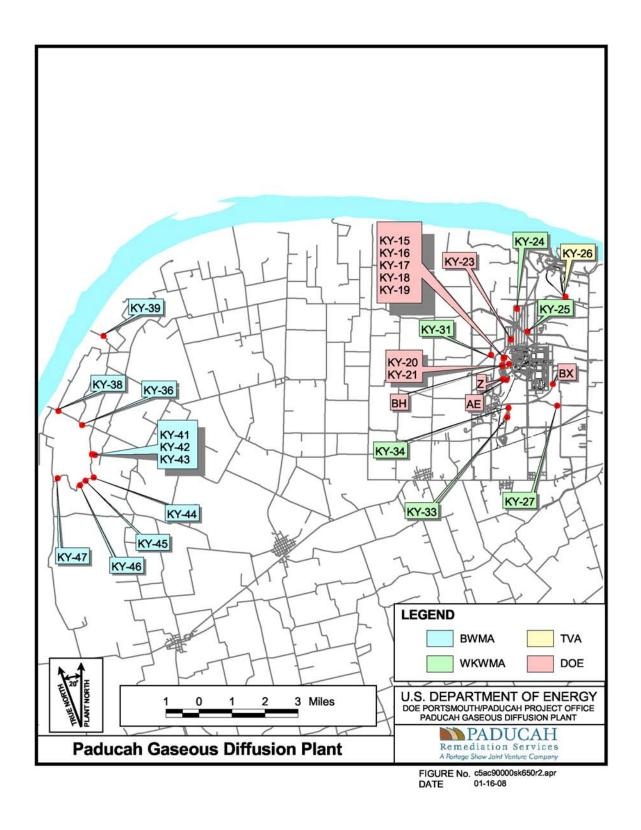


Figure 1. Newly Identified Rubble Area Locations

1.2 PROJECT OBJECTIVES

The study was designed to obtain sufficient data of known quality to support the following objectives:

- Determine if contamination from PGDP is present in the rubble and/or the soils contacting rubble.
- If contamination is present, define the nature and extent of contamination to determine if future action is necessary.

1.3 STUDY AREA BACKGROUND

PGDP, located within the Jackson Purchase region of western Kentucky, is an active uranium enrichment facility owned by the DOE. PGDP was owned and managed first by the Atomic Energy Commission and the Energy Research and Development Administration, DOE's predecessors; DOE then managed PGDP until 1993. On July 1, 1993, the United States Enrichment Corporation assumed management and operation of the PGDP enrichment facilities under a lease agreement with DOE. DOE retains ownership of the enrichment complex. The DOE Portsmouth/Paducah Project Office (PPPO) is responsible for certain environmental restoration activities associated with PGDP (CERCLIS # KY8-890-008-982) and serves as the lead agency under the FFA for response actions at PGDP. EPA Region 4 and KDEP serve as the regulatory oversight agencies for the facility.

1.3.1 Previous Studies

Previous studies are referenced to provide information on previously identified rubble areas and how they were investigated, similar to the current approach presented in this document. Results of previous studies of rubble areas at PGDP and surrounding areas are presented in four reports (IT Corp. 1989; PGDP 1992; CH2M HILL 1992; DOE 1995). Of these studies, the WAG 17 RFI (DOE 1995) was the most extensive investigation, with some areas of concern (AOCs) from WAG 17 referred to WAG 25, which is now part of the SWOU. During the RFI, 37 AOCs were investigated. The RFI was completed between October and December 1995.

The RFI employed a step-wise approach, which relied on field screening techniques to identify areas of suspected contamination followed by fixed laboratory measurements to quantify potential contamination. The field screening techniques were visual inspection; radioactivity surveys for alpha, beta, and gamma radioactivity; and sampling and analysis using polychlorinated biphenyl (PCB) test kits. Samples were collected for fixed laboratory analysis if field radioactivity values exceeded local background levels and/or if field PCB results exceeded 1 part per million.

Soil/sediment samples were analyzed in a fixed-base laboratory for radionuclides, target analyte list metals, and PCBs. Organic constituents other than PCBs were excluded from characterization. The following radionuclides were evaluated: technetium-99, thorium-228, thorium-230, thorium-232, uranium-234, uranium-235, uranium-238, neptunium-237, plutonium-239, plutonium-242, and americium-241.

The rubble areas were grouped considering the use of rubble. These groups were as follows:

- Stream bank and erosion control
- Dam and structural support
- Bridge support and erosion control

- Roadway stabilization
- Isolated rubble areas

The WAG 17 RFI was organized further by dividing AOCs into three groups (Category 1, Category 2, and Category 3 AOCs) using results from previous investigations. Table 1 summarizes the logic used in categorizing the rubble areas investigated as part of WAG 17.

Table 1. WAG 17 AOC Categories

Category	Description	Surveys Employed
1	Demonstrated radiological contamination of concrete, soil, or sediment. PCBs and metals associated with PGDP activities also were analyzed.	Radioactivity, PCB, Visual
2	No demonstrated radiological contamination of concrete or soil, but field reconnaissance/process knowledge indicated the possibility of PCB or metals contamination.	PCB, Visual
3	No radiological contamination of concrete or soil; located within areas of known radiological and/or PCB contamination; visually inspected only.	Visual

The findings of the WAG 17 RFI are provided in the Remedial Investigation Report (DOE 1997a) and in the WAG 17 Record of Decision (DOE 1997b).

1.4 REGULATORY OVERVIEW

PGDP was placed on the National Priorities List on May 31, 1994. In accordance with Section 120 of Comprehensive Environmental Response, Compensation, and Liability Act (CERCLA), DOE entered into an FFA with EPA Region 4 and Kentucky. The FFA established one set of consistent requirements for achieving comprehensive site remediation in accordance with CERCLA and RCRA, including stakeholder involvement.

The DOE PPPO is responsible for environmental management activities associated with PGDP (CERCLIS# KY8-890-008-982) and serves as the lead agency for remedial actions at PGDP. EPA Region 4 and KDEP serve as the regulatory oversight agencies for the facility.

Rubble Areas are identified in the notification letter dated February 16, 2007.

Historical research was performed to attempt to determine the origin of the areas and in response to EPA's previous request for soil and rubble area information pursuant to RCRA 3007 (2007). The origin of the Rubble Areas remains unknown.

2. AREA DESCRIPTION

2.1 RUBBLE AREAS

In total, 29 rubble areas were identified in the Notification of Soil and Rubble Areas (See Figure 1) as follows:

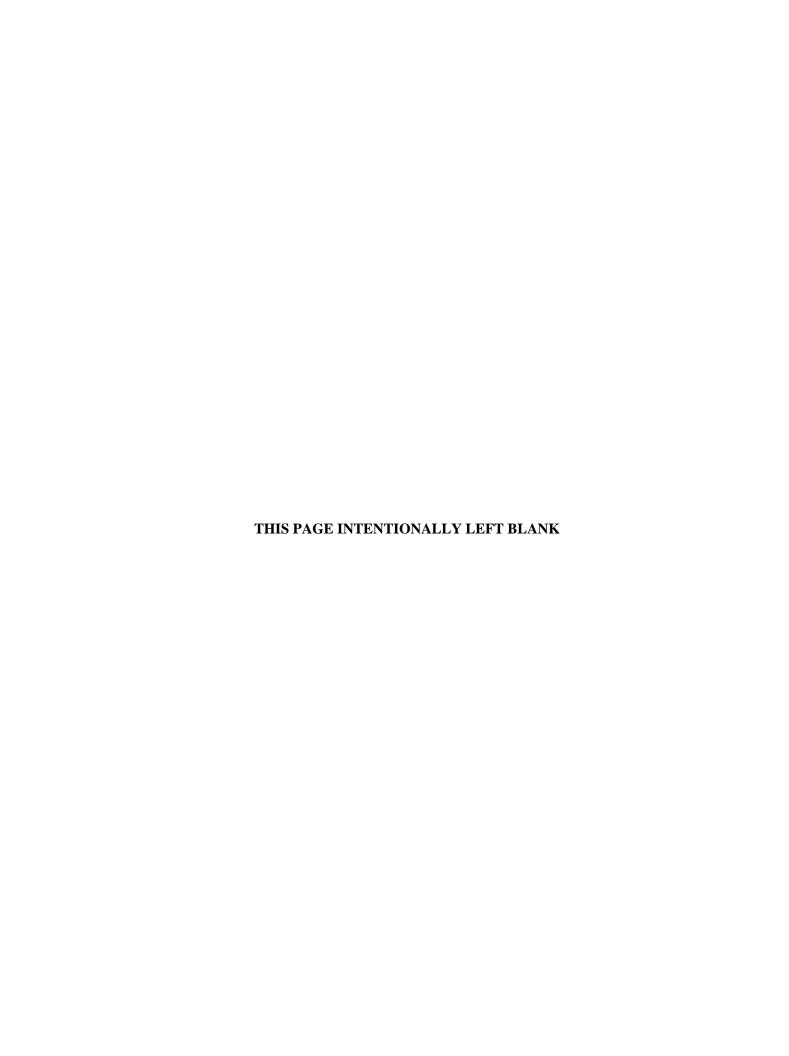
- Twelve rubble areas have been identified on DOE Reservation property, four of which are located on property licensed to the West Kentucky Wildlife Management Area (WKWMA);
- One has been identified on private lands managed by the Tennessee Valley Authority (TVA);
- Six rubble areas have been identified on WKWMA property; and
- Ten rubble areas have been identified in Ballard Wildlife Management Area (BWMA).

The origin of 28 of the 29 newly identified rubble areas is unknown. The origin of the remaining rubble area (KY-26 on Figure 1) is thought to be TVA Shawnee Steam Plant material. Seventeen of the rubble areas currently serve a number of functions including bank and erosion control, dam and structural support, and roadway stabilization. The remaining 12 are isolated rubble.

Five of the 29 rubble areas (KY-18, KY-23, AE, BH, and BX) on DOE property were removed as a maintenance action as requested by DOE in a letter dated April 28, 2008, and verbally concurred upon May 29 and 30, 2008, by Kentucky and EPA, respectively (documented in e-mail dated May 29 and 30, 2008). No contamination was found and the material was to be placed in the on-site C-746-U Landfill.

Based on field reconnaissance, the rubble areas range in size from a 7 ft x 3 ft area that consists of rubble pieces to a 60 ft x 30 ft area forming a wall used for erosion control. The rubble areas include the following varied materials:

- Wood planks
- Railroad ties
- Wooden benches
- Metals stands
- Metal pipes and pieces
- Crushed 55-gal drums
- Metal and concrete culverts
- Plastic dishes
- Cinder blocks
- Clay pipes



3. FIELD SURVEYING AND SAMPLING APPROACH

3.1 APPROACH

The approach for the rubble areas is consistent with industry standard guidance. Similar studies such as WAG 17, in addition to 2006 radiological survey data, indicate there is no widespread contamination in rubble areas. The planned approach was implemented consistent with Figure 2.

All 29 areas were visually inspected and radiologically surveyed, with global positioning system (GPS) coordinates documented.

3.1.1 Evaluation of Rubble not on DOE Property

The origins of rubble areas on lands held by TVA, WKWMA, or BWMA are unknown. The emphasis of the survey effort for rubble not on DOE property was to evaluate and document radiological condition, and to visually inspect and obtain GPS coordinates.

Seventeen of the rubble areas are not on DOE property [See Appendix C of the Sampling and Analysis Plan (SAP) for Rubble Areas]: one on TVA property; six on the WKWMA; and ten on BWMA as follows: TVA–KY-26; WKWMA–KY-24, KY-25, KY-27, KY-31, KY-33, and KY-34; BWMA–KY-36, KY-38, KY-39, KY-41, KY-42, KY-43, KY-44, KY-45, KY-46, and KY-47. Of these 17 rubble areas not on DOE property with an unknown origin, 9 are considered serving a beneficial function (KY-27, KY-33, KY-34, KY-36, KY-41, KY-42, KY-44, KY-45, and KY-47) with the remainder considered as isolated rubble (KY-24, KY-25, KY-26, KY-31, KY-38, KY-39, KY-43, and KY-46).

All of the rubble not on DOE property was free of radiological contamination, no visual oil staining was noted, and the origin of the rubble was undetermined.

3.1.2 Evaluation of Rubble Serving A Beneficial Function on and off DOE Property

Rubble areas serving a beneficial function were visually inspected and radiologically surveyed with GPS coordinates documented. Examples of rubble serving a beneficial function include the following:

- Stream bank and erosion control
- Dam and structural support
- Bridge support and erosion control
- Roadway stabilization

The total number of rubble areas serving a beneficial function is 17; 3 are located on WKWMA (KY-27, KY-33, and KY-34); 6 on BWMA (KY-36, KY-41, KY-42, KY-44, KY-45, and KY-47); and 8 on DOE (KY-15, KY-16, KY-17, KY-19, KY-20, KY-21, AE, and BX).

The remaining 12 rubble areas are considered isolated rubble and are as follows: TVA–KY-26; WKWMA–KY-24, KY-25, and KY-31; BWMA–KY-38, KY-39, KY-43, and KY-46; and DOE–KY-18, KY-23, BH, and Z.

It should be noted that rubble area Z is on DOE property, but it is a large clay pipe connected to a Kentucky Ordnance underground pipeline and not considered DOE responsibility.

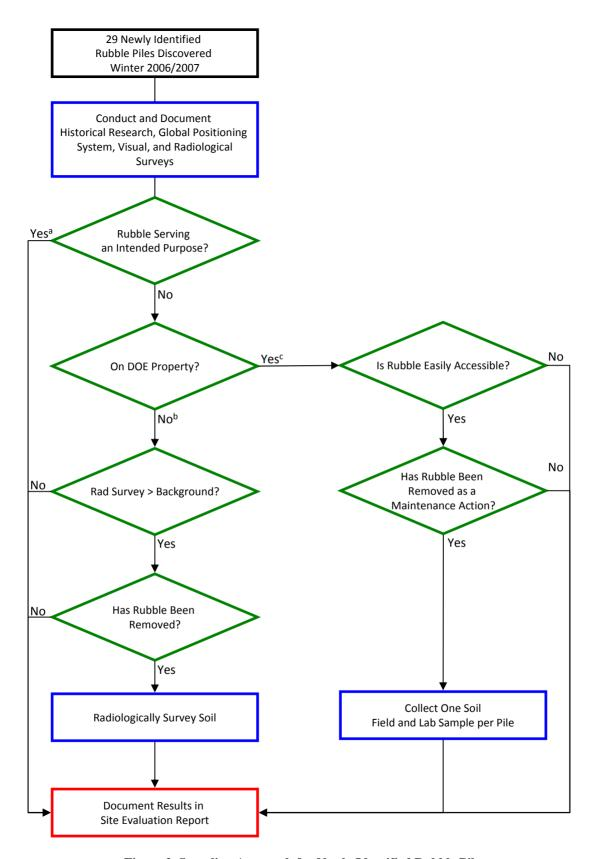


Figure 2. Sampling Approach for Newly Identified Rubble Piles

^a 17 piles serving an intended purpose (3 West Kentucky Wildlife Management Area, 6 Ballard Wildlife Management Area, and 8 DOE)

^b 8 piles not on DOE property and not serving an intended purpose

^c 4 piles on DOE Property and not serving an intended purpose

All of the rubble on or off DOE property serving a beneficial function was free of radiological contamination, no visual oil staining was noted and the origin of the rubble was undetermined, with one exception. The exception is that KY-19 had fixed radiological contamination present at 200 counts per minute (50 cpm is considered background). KY-19 includes an area of approximately 80 ft by 20 ft and includes one concrete slab and a 6 ft long, 1 inch metal pipe with fixed radiological contamination.

See Table 2 for a summary of rubble areas by owner and serving a beneficial function vs. isolated rubble.

Table 2. Rubble Areas

Owner	BWMA	DOE	TVA	WKWMA	Totals
Serving a	KY-36	KY-15		KY-27	
beneficial	KY-41	KY-16		KY-33	
function	KY-42	KY-17		KY-34	
	KY-44	KY-19			
	KY-45	KY-20			
	KY-47	KY-21			
		*AE			
		*BX			
Totals	6	8	0	3	17
Isolated	KY-38	*KY-18	KY-26	KY-24	
Rubble	KY-39	*KY-23		KY-25	
	KY-43	*BH		KY-31	
	KY-46	**Z			
Totals	4	4	1	3	12
Grand Total	10	12	1	6	29
* Removed as a maintenance action					
** Not Considered DOE responsibility					

3.1.2.1 Evaluation of rubble areas that DOE removed as a maintenance activity and on DOE property

For rubble in five areas (KY-18, KY-23, AE, BH, and BX) that DOE has removed as a non-CERCLA maintenance activity, the following steps were taken to verify that underlying soils are not contaminated:

- Conducted and documented a 100% radiological survey of all underlying soil surfaces.
- Examined all underlying soil and/or sediment surfaces for oil staining.
- Collected one soil sample from beneath each area for parameters identified in the SAP.

Although rubble areas AE and BX were considered as serving an intended purpose, in addition to concrete used for roadway stabilization, AE contained crushed drums and piping that was removed and concrete used for roadway stabilization at BX was removed due to the roadway culvert being replaced.

All of the rubble on DOE property was free of radiological contamination, no visual oil staining was noted and the origin of the rubble was undetermined, with one exception. The exception is that KY-19 had fixed radiological contamination present at 200 counts per minute (50 cpm is considered background). See Appendix A for this information noted on the checklists.

3.1.3 Surveys

Each rubble area, including a 3-ft buffer zone surrounding the rubble, was visually inspected, radiologically surveyed, and surveyed using GPS.

The following field observations were documented in the project field logbook as applicable for each rubble area (See Appendix A for the checklist documenting this information for each rubble area).

- Can the area be accessed by driving in a car?
- Are there any markings on the concrete that indicate where it may have originated?
- Are there any physical characteristics associated with the rubble that pose obvious hazards?
- Are there any oil stains on the surface of the rubble?
- Would the size of any rubble allow members of the public to remove it by hand $(< 1 \text{ ft}^2)$?
- Is the rubble currently serving a beneficial function (e.g., stream bank stabilization)?
- Does the radiological survey indicate readings greater than background?
- What are the four point GPS readings?

3.1.4 Sampling

The following sections detail the process that was used to collect samples from soil underlying any rubble areas on DOE property removed as a non-CERCLA maintenance activity.

One surface soil grab sample (0-1) ft) was collected at the lowest point beneath the removed area.

Soil samples underwent field X-ray florescence (XRF) measurements for RCRA metals, total uranium, and PCB field measurements. Detection limit for uranium (field) was 8 mg/kg and for PCBs (field) was 1 mg/kg. The field data, including metals and PCBs, in addition to the fixed laboratory data can be found on the CD, Appendix B. The samples collected following removal also were submitted for the following fixed laboratory analyses: (a) radiochemistry, (b) total metals, (c) PCBs and asbestos. Table 3 identifies the constituents that were characterized using fixed laboratory analyses.

The data indicates that all constituents are near or within twice background levels (DOE 2001). The uranium result in soil below pile BX (removed as a maintenance action) indicated 7.57 mg/kg uranium that is within twice the background level of 4.9 mg/kg. (See Appendix B for the data associated with removal of the rubble areas as a maintenance action). The method used for measuring total uranium in soil was SW846-6020, which is Inductively Coupled Plasma-Mass Spectrometry (ICP-MS). The method for measuring isotopic uranium in soil was Alpha Spectrometry. The appropriate qualifiers will be placed on the isotopic uranium data once these qualifiers have been agreed to by all parties.

Table 3. Fixed Laboratory Analyses for Soil Sampling

Analysis	CRDL ^a	Analytical Method:	Analysis	CRDL	Analytical Method:
PCBs (Aroclors/Total)	130 μg/kg	EPA 3540/8082	²³⁵ U wt% (enrichment)		Alpha Spec
Gamma-emitting radionuclides	0.1 pCi/g	Gamma Spec	Uranium-238	0.05 pCi/g	Alpha Spec
Americium-241	0.05 pCi/g	Alpha Spec	Arsenic	1 mg/kg	EPA 6020
Neptunium-237	0.05 pCi/g	Alpha Spec	Barium	2.5 mg/kg	EPA 6010
Plutonium-239/240	0.05 pCi/g	Alpha Spec	Cadmium	0.5 mg/kg	EPA 6020
Thorium-228	0.05 pCi/g	Alpha Spec	Lead	1.0 mg/kg	EPA 6020
Thorium-230/232	0.05 pCi/g	Alpha Spec	Mercury	0.2 mg/kg	EPA 7471
Total Uranium	1.0 mg/kg	EPA 6020	Selenium	1.0 mg/kg	EPA 6020
Uranium-234	0.05 pCi/g	Alpha Spec	Silver	1 mg/kg	EPA 6020
Uranium-235 radioactivity	0.05 pCi/g	Alpha Spec	Zinc	20 mg/kg	EPA 6010
Plutonium-238	0.05 pCi/g	Alpha Spec	Asbestos	Pass/Fail	ASTM D 6480-05
Technitium-99	1 pCi/g	Liquid Scintillation	Chromium	1 mg/kg	EPA 6010 or 602

3.1.5 Survey and Sampling Implementation Techniques

Data acquisition relied on both field measurements and fixed laboratory data to determine if contamination issues exist in the underlying soils. Field screening and visual inspection comprised most of the initial data gathering, with laboratory and ex situ field analysis occurring only to support investigation of areas of suspected contamination. Field methods included field radioactivity measurements using a GM Probe[©]. Field methods for soils and/or sediment underlying removed rubble included RCRA metals + uranium using XRF and PCBs using immunoassay/colorimetric test kits as outlined in the SAP. In addition, in regard to fixed-base laboratory isotopic uranium analyses, it should be noted that nitric acid was used for dissolution. The data in the database will be qualified to note the use of nitric acid in lieu of hydrofluoric acid during dissolution.

The following standard operating procedures were used for the calibration, maintenance, and use of noted field methods:

- PRS-RAD-0506, Radiological Protection Operating Guide
- PRS-RAD-1309, Setup for Operability Tests of Portable Field Instruments
- Method 6200, Field Portable X-Ray Fluorescence Spectrometry for the Determination of Elemental Concentrations in Soil and Sediment
- NITON XLi 700 Series Environmental Analyzer User's Guide
- Hach Pocket ColorimeterTMII Test Kit Immunoassay Instruction Manual

3.2 FIELD QUALITY CONTROL SAMPLES

Field quality control samples included the following: field splits and field blanks. Both field splits and field blanks were collected and analyzed at a minimum frequency of one for every 20 samples collected or 5%. As only five samples were collected, only one field split and one field blank were collected. All quality control sample results including field blank and field split results were noted as acceptable in the data assessment checklist. Although serial dilution exceedances did occur, they did not adversely affect the quality of the data.

Subsurface sampling was not required for the rubble verification effort; therefore, equipment rinseates were not collected.

3.2.1 Deviations from the SAP

Several piles as noted in the completed checklists initially were unable to be accessed due to fallen trees or limbs from the January 2009 ice storm. Once access was cleared, the checklists were completed on a second form. Also, a few of the areas could not be accessed entirely to provide radiological survey or GPS data due to high water in the ditch or creek. The portion of the area that was accessible, however, was surveyed. Those rubble areas that could not be 100% accessed due to water included KY-17, 18, 19, 20, 21, 34, 41, and 44. A minimum of 50% of the rubble typically was surveyed, with the exception of one (40%), as noted in the completed checklists. In addition, some rubble areas such as KY-31 and KY-38 may have varying descriptions from the SAP compared to what is presented in this SER. The areas were documented using GPS coordinates, and the varying descriptions, based upon multiple interpretations by inspectors, do not have an adverse impact on determining if contamination is present at the rubble areas. Inspections occurred during the summer (full foliage) for the SAP and then during the winter (after ice storm) for the implementation of the SAP which also attributed to varying descriptions.

On another note, drums were identified off DOE property at KY-24 that appeared to contain "Formula 480 Liquid Clay Concrete" and "Quaker State Motor Oil."

4. DISCUSSION AND RESULTS

The following section presents and evaluates the results for the Rubble Areas investigation. It includes a discussion of the conceptual site model (CSM) as it was defined for investigation planning and a discussion of findings.

4.1 CONCEPTUAL SITE MODEL

The following information describes the CSM for the rubble areas (see Figure 3). Recreational activities known to take place in and around the PGDP rubble areas include the following:

- Bow Hunting
- Field trials (horses and dogs)

Although not authorized, other recreational uses such as hiking also are possible; therefore, recreational user exposure to rubble or to surface soils potentially contaminated by rubble is the primary exposure pathway. The recreational user could be exposed to contaminants through contact with rubble or with surface soils potentially contaminated by rubble through the following exposure routes:

- External exposure (ionizing radiation) (most likely)
- Dermal contact
- Incidental ingestion
- Inhalation

Recreational user exposure through the dermal contact, incidental ingestion, and inhalation exposure routes is limited given that most rubble areas and soils or sediments in the adjoining areas are covered by vegetation continually. Industrial worker exposure would be similar for nonintrusive activities.

Rubble areas proximal to surface water drainage areas could result in several potential secondary exposure routes for human health and the environment. The majority of the secondary routes assume contaminants either have been released to adjacent waterways or moved through the food chain. Precipitation could result in contaminant migration from the rubble areas, if contaminated. Surface water or sediment samples (if required) will be collected as part of the future SWOU Off-Site investigation.

Plant uptake and corresponding accumulation in animal tissue is unlikely, but soil ingestion as part of normal feeding activities may be a complete pathway if surrounding soils and sediments were contaminated. While ecological receptors may be exposed to on-site contaminants, the primary focus of the characterization effort was to determine risks to human health. Current plans are to conduct the ecological risk assessment in future remedial investigative activities for the Surface Water Operable Unit.




Figure 3. Conceptual Site Model

4.2 SURVEY RESULTS

The rubble areas were visually surveyed to determine if they can be accessed easily, picked up by hand, provide information as to its origin, determine if it is being used for a beneficial purpose and determine if any oil staining is present. The areas also were radiologically surveyed to determine if the rubble may be contaminated. Results indicate that none of the rubble areas were greater than twice background, and no signs of visual contamination were present, with one exception. KY-19, used for bank stabilization, was noted to have fixed radiological contamination at a fixed point previously identified in the SAP as "unfiltered 200 counts per minute; fixed contamination." (See Appendix A for completed Rubble Area SAP Field Checklist for all 29 rubble areas). The 2009 survey results confirmed the fixed contamination. The five soil samples collected below the five rubble areas removed as a maintenance action (KY-18, KY-23, AE, BH, and BX) were sampled and analyzed for radiological, PCBs, and metals parameters. All data for the five samples are included on a CD in Appendix B. Results from soil sampling beneath the five rubble areas removed as a maintenance action indicate levels below or near background (DOE 2001). No information was found as to the origin of the rubble. In addition, please see Table 4 for Rubble Area GPS coordinates.

Table 4. Rubble Pile GPS Coordinates

Rubble Pile	Easting ^a	Northing ^a	Elevation ^b
KY-15	591852.4	226866.2	363.5
	591851.4	226869	365.1
	591846.7	226865.8	369.9
	591848.5	226864.3	366.4
KY-16	591845	226867.8	365.6
	591846.1	226872.7	369.3
	591842	226875.3	356.0
	591838.9	226868.4	367.4
KY-17	591828.8	226847.1	366.6
	591826.2	226846.1	368.6
	591822.4	226848.6	365.6
	591822.6	226851	359.8
KY-18	591823.2	226835.7	364.5
	591823.2	226835.7	364.5
	591823.2	226835.7	364.5
	591823.2	226835.7	364.5
KY-19	591828.7	226865.2	371.6
	591827.8	226864.4	359.8
	591831.3	226860.5	367.5
	591849.9	226860.3	364.3
KY-20	591506.6	226628.5	365.6
	591532.2	226632	364.9
KY-21	591492.9	226627.6	366.2
	591467.2	226666.4	365.3
KY-23	592756.3	227599.8	NA
	592754.5	227594.1	NA
	592770.6	227587.5	NA
	592774.5	227590.9	NA


Table 4. Rubble Pile GPS Coordinates (Continued)

Rubble Pile	Easting ^a	Northing ^a	Elevation ^b
KY-24	593841.2	228374.8	370.8
	593811.1	228364.1	384.3
	593817.6	228336.8	376.3
	593861.7	228348.4	373.1
KY-25	592606.6	228407.6	380.0
	592598.1	228427.1	385.2
	592600.6	228428.2	391.2
	592611.7	228410.6	376.0
KY-26	593480.9	230749.7	362.8
	593480.9	230754.5	359.4
	593495.1	230751.5	360.6
	593495.4	230755.1	360.7
KY-27	588699.7	228394.1	396.9
111 2,	588702.2	228385.7	388.9
-	588695.5	228388	389.2
KY-31	592175.3	226898.5	361.5
11.1 5.1	592176.9	226893.6	373.6
-	592177.4	226896.3	373.0
	592176.1	226902.1	353.0
KY-33	589071.2	225923.5	414.9
K1 33	589068.2	225925	440.5
	589067.4	225923.6	421.6
-	589074	225921.8	413.2
KY-34	589457.2	226150.1	400.2
K1-34	589447.4	226146.4	398.9
-	589456.6	226129.3	390.4
-	589467.9	226135.7	396.8
KY-36	596775.8	206367.9	319.1
K1-30	596774.3	206363.5	315.1
-	596857.8	206334.5	313.0
-	596858	206338	318.3
KY-38			
K1-36	597530.9	205700.3	319.4
-	597529.5	205698.7	322.6
-	597532.5	205697.4	325.6
VV 20	597533.7	205699.4	323.0
KY-39	600116.2	209109.8	323.3
-	600114.9	209113	314.4
-	600115.2	209113.4	323.5
1737 41	600113.7	209110.1	320.2
KY-41	594962.3	206454.1	323.1
1737 40	594944.3	206506.2	319.9
KY-42	594968.5	206436.4	315.5
	594969.4	206431.1	314.9
	594981.5	206436.6	329.6
T777 10	594978	206442.2	321.0
KY-43	594965.7	206427.9	327.2
	594941.3	206428.8	1328.9
	594944.4	206439.4	316.6
	594962.5	206436.1	321.2
KY-44	593893.5	206093.5	326.2

Table 4. Rubble Pile GPS Coordinates (Continued)

Rubble Pile	Easting ^a	Northing ^a	Elevation ^b
KY-45	593879.4	205672.6	314.3
	593874.7	205672.7	311.7
	593874.8	205667.3	326.3
	593877.1	205667.8	326.6
KY-46	593804	205209.1	312.6
	593801.4	205211.4	301.7
	593799.5	205209	297.5
	593799.9	205205.6	318.0
KY-47	594485.1	204427.8	316.8
	594486.5	204433.9	324.7
	594483.6	204435	319.8
	594482.4	204427.7	318.7
AE	590774.9	226572.1	379.5
	590777.7	226574.4	370.3
	590776.3	226578.1	371.7
	590773.2	226575.9	384.0
BH	589736.9	228588.5	376.3
	589748.3	228591.9	378.4
	589744.1	228601.1	382.5
	589734.1	228594.4	376.1
BX	591411	226976.4	352.6
	591388.9	227007.9	365.7
	591452.9	227015.6	378.2
	591485.3	226970.7	378.6
Z	590892.9	226413.5	369.8
	590894.4	226415.5	375.7
	590896.8	226414.1	378.2
	590895.7	226411.9	379.0

^a Coordinates are provided in North American Datum 1983 Kentucky State Plane, South Zone (m).
^b Elevation is in ft amsl.
NA–Not Available



5. CONCLUSIONS

The following provides a summary of the major findings and conclusions for the rubble areas evaluation. The objectives of the rubble areas investigation were to do the following:

- Determine if contamination from PGDP is present in the rubble and/or the soils contacting rubble.
- Define the nature and extent of contamination to determine if future action is necessary, if contamination is present.

Consistent with Section 40 *CFR* § 300.420(c)(5) of the National Contingency Plan (NCP), information on the nature of waste handling, known contaminants, pathways of migration of contaminants, human and environmental targets, and a recommendation on further action is contained in this report.

Consistent with Section 40 CFR § 300.415(b)(2) of the NCP, the factors that should be considered in determining the appropriateness of a removal action for rubble areas are discussed below.

(i) Actual or potential exposure to nearby human populations, animals, or food chain from hazardous substances or pollutants or contaminants.

Laboratory results were below or near background. KY-19 rubble currently is used for bank stabilization and was noted to have fixed radiological contamination previously identified in the SAP as "unfiltered 200 counts per minute; fixed contamination." PCBs were not detected.

- (ii) Actual or potential contamination of drinking water supplies or sensitive ecosystem.
 - There is no known use of groundwater or surface water for drinking water, feedstock watering, or crop irrigation from the rubble areas.
- (iii) Hazardous substances or pollutants or contaminants in drums, barrels, tanks, or other bulk storage containers that may pose a threat of release.

There are no containers or tanks associated with the rubble areas.

(iv) High levels of hazardous substances or pollutants or contaminants in soils largely at or near the surface that may migrate.

Survey results from rubble areas indicate no migration is occurring.

(v) Weather conditions that may cause hazardous substances or pollutants or contaminants to migrate or be released.

Survey results from rubble areas indicate no migration is occurring.

(vi) Threat of fire or explosion.

The rubble areas do not present a threat of fire or explosion.

(vii) The availability of other appropriate federal or state response mechanisms to respond to the release.

This factor is not applicable to the rubble areas.

(viii) Other situations or factors that may pose threats to public health or welfare of the United States or the environment.

There are no other situations or factors at the rubble areas that would pose a threat to public health or the environment.

5.1 NATURE AND EXTENT OF CONTAMINATION

Radiological survey results were at or below background for the 29 rubble areas as a result of implementing the field work as discussed and as prescribed in the approved SAP, with one exception. KY-19, used for bank stabilization, was noted to have fixed radiological contamination previously identified in the SAP as "unfiltered 200 counts per minute; fixed contamination." No evidence was found of a release of hazardous waste or hazardous constituents that would pose a current or potential threat to human health or the environment. Additionally, no indication was found of treatment, storage, or disposal of solid or hazardous waste, with the exception of drums located off DOE property at KY-24 that appeared to contain "Formula 480 Liquid Clay Concrete" and "Quaker State Motor Oil."

5.2 HUMAN HEALTH RISKS

The radiological results used to quantify risks and hazards were below or near background levels for all 29 rubble areas with the exception of KY-19, as noted previously. Radiological results are below recreational user screening levels for a 1 mrem/year dose and, therefore, below the "walk away" level in the PGDP Risk Methods Document (DOE 2001).

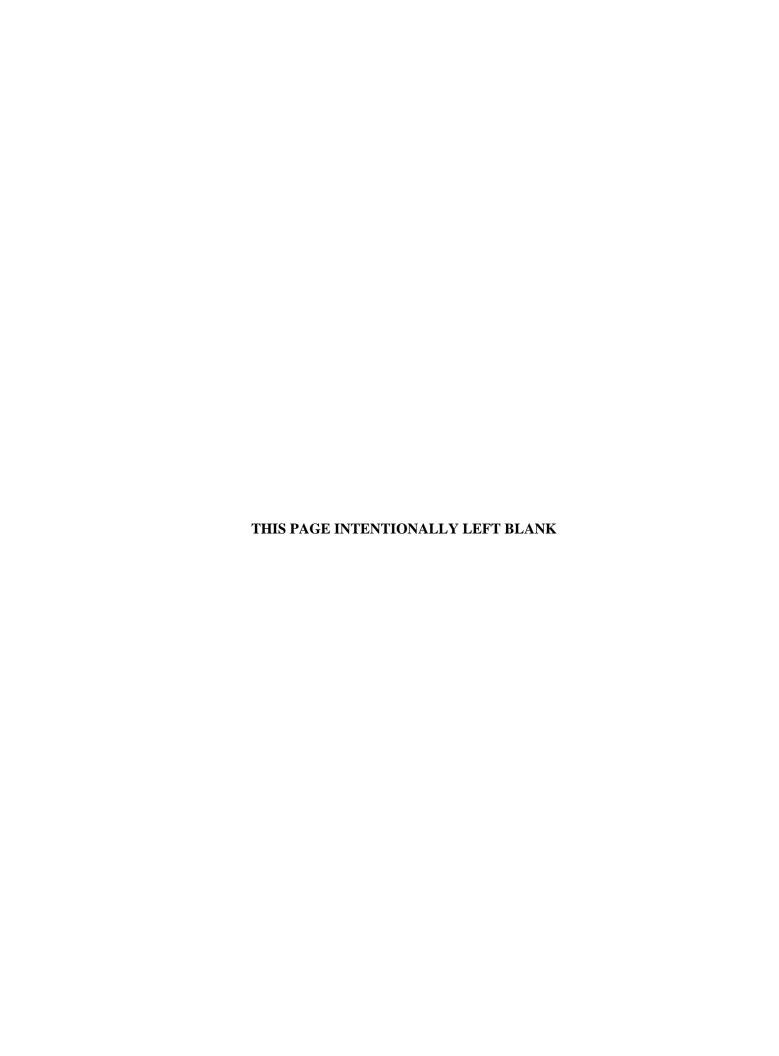
6. RECOMMENDATIONS

The following provides recommendations for future activities at rubble areas. The recommendations are based on the findings of the investigation and lessons learned during the planning and execution of study efforts at the rubble areas.

6.1 FUTURE ACTIVITIES

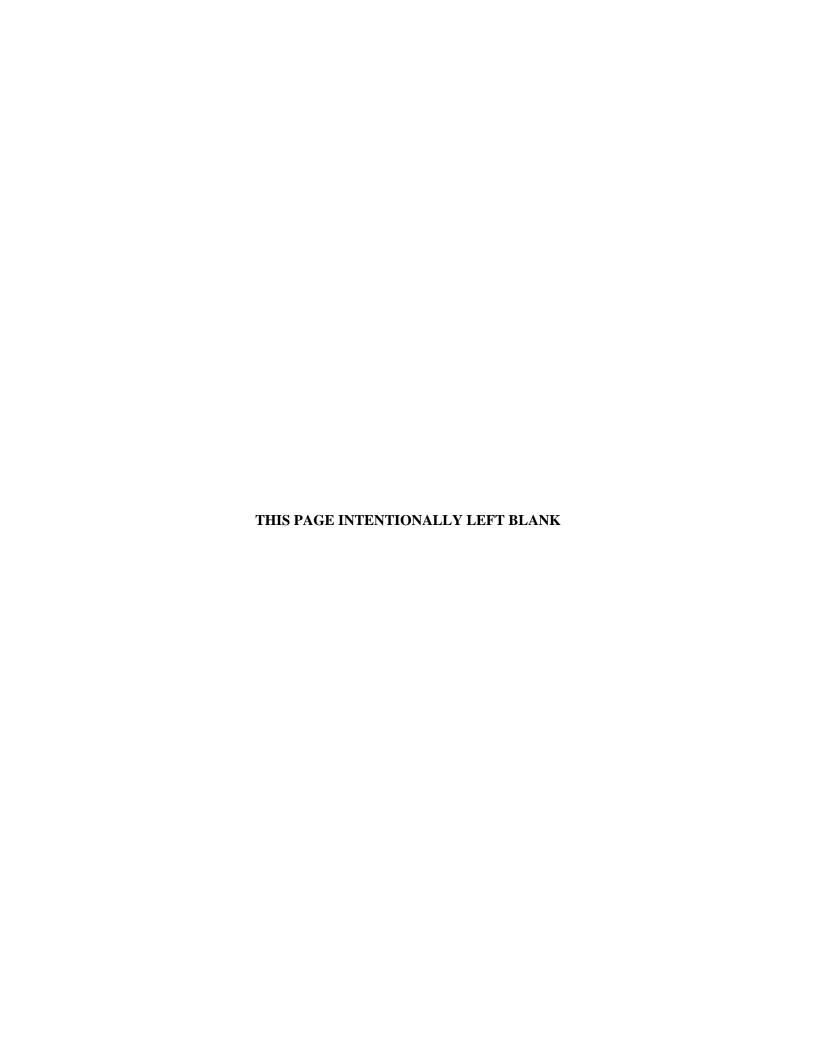
The following are recommendations based on the findings of the 29 rubble areas:

- No removal action is recommended for the rubble areas at this time.
- SWMU Assessment Reports are not recommended for the rubble areas. The only exception is KY-19 that indicated fixed radiological levels (200 counts per minute) above background. KY-19 is recommended as an AOC and as a result, a SWMU/AOC Assessment Report is provided in Appendix C.
- The factors described in 40 *CFR* 300.415 (b)(2) will be considered in determining whether a removal action for KY-19 (currently used for bank stabilization) is appropriate. KY-19 has been assigned to the Soils Operable Unit. If it is determined that a removal action is appropriate for this location due to actual or potential exposure of fixed radiological contamination to nearby populations, a removal notification will be made under Section X of the FFA.



7. REFERENCES

- CH2M HILL 1992. Results of Site Investigation, Phase II, Paducah Gaseous Diffusion Plant, KY/SUB/13B97777C P-03/1991/1, April.
- DOE (U.S. Department of Energy) 1995. Resource Conservation and Recovery Act (RCRA) Facility Investigation Work Plan for Waste Group Area Grouping (WAG) 17 at the Paducah Gaseous Diffusion Plant, Paducah, Kentucky, October.
- DOE 1997a. Resource Conservation and Recovery Act Facility Investigation/Remedial Investigation at Paducah Gaseous Diffusion Plant, Paducah, Kentucky, Volume 1, DOE/OR/07-1404/V1&D2, April.
- DOE 1997b. Record of Decision for Waste Area Group 17 at the Paducah Gaseous Diffusion Plant, Paducah, Kentucky, DOE/OR/06-1567&D1, September.
- DOE (U.S. Department of Energy) 2001. Methods for Conducting Risk Assessments and Risk Evaluations at the Paducah Gaseous Diffusion Plant, Paducah, Kentucky, Volume 1, Human Health, DOE/OR/07-1506&D2, December.
- DOE 2008. Sampling and Analysis Plan for Rubble Areas at the Paducah Gaseous Diffusion Plant, Paducah, DOE/LX/07-0060&D2, Secondary Document, U. S. Department of Energy, Paducah, KY, September.
- EPA (U.S. Environmental Protection Agency) 1998. Federal Facility Agreement for the Paducah Gaseous Diffusion Plant, DOE/OR/07-1707, U.S. Environmental Protection Agency, Atlanta, GA, February.
- IT Corp (International Technology Corporation) 1989. *Preliminary Radiological Characterization of Ogden Landing Road Concrete Rubble Site*, IT/NS-80-131.
- PGDP (Paducah Gaseous Diffusion Plant) 1992. *PGDP Environmental Restoration Health Physics Special Purpose/Routine Radiological Survey Results*, Survey No. 92-SP-317-S.



APPENDIX A COMPLETED RUBBLE PILE SAP FIELD CHECKLISTS



Rubble Pile Designation KY-1.5 DATE: 2-17-09

- 1. Are the rubble areas easily accessible?
 - Can the area be accessed by driving in a car?

Yes No

- Can rubble be picked up by hand (< 1 ft²)?

Yes No

2. Are there any physical characteristics associated with the rubble that pose obvious

hazards? If yes, describe below.

Yes No

3. Are there any markings on the concrete that indicate where it may have originated?

If yes, describe below.

Yes No

4. Are there any oil stains on the surface of the rubble?

Yes No

- 5. Is the rubble currently serving a beneficial function (e.g., stream bank stabilization)? Yes No If yes, describe below.
- 6. Does the radiological survey indicate readings greater than background?

Yes No

7. Collected the four point GPS readings?

Yes No

8. If rubble has been removed by a previous DOE maintenance action, is the soil

underlying the rubble contaminated?

- Does the soil underlying the rubble have oil staining?

Yes No

If yes, then collect field and lab samples.

- Is the Rad survey > background?

Yes No

If yes, then collect field and lab samples of the soil beneath the removed rubble.

- Collected the four point GPS readings?

Yes No

Notes:

DUE TO THE MINTER ICE STORM THE RUBBLE
PILE WAS NOT SURVEYED OVERHEAD LIMBS
AND/OR DOWNED TREES POSE HEALTH & SAFETY
CONCERNS, THE DEBRIS WILL HAVE TO BE REMOVED
TO ALLOW FOR SAFE ACCUESS.

Rubble Pile Designation KY-15 3/17/09

	3/17/09	
1.	Are the rubble areas easily accessible?	
	- Can the area be accessed by driving in a car?	Yes No
	- Can rubble be picked up by hand (< 1 ft ²)?	Yes No
2.	Are there any physical characteristics associated with the rubble that pose obvious	*****
	hazards? If yes, describe below.	Yes No
3.	Are there any markings on the concrete that indicate where it may have originated?	
	If yes, describe below.	Yes No
4.	Are there any oil stains on the surface of the rubble?	Yes No
5.	Is the rubble currently serving a beneficial function (e.g., stream bank stabilization)?	Yes No
	If yes, describe below.	
6.	Does the radiological survey indicate readings greater than background?	Yes (No
7.	Collected the four point GPS readings?	Yes No
8.	If rubble has been removed by a previous DOE maintenance action, is the soil	(NO)
	underlying the rubble contaminated?	
	- Does the soil underlying the rubble have oil staining?	Yes No
	If yes, then collect field and lab samples.	
	- Is the Rad survey > background?	Yes No
	If yes, then collect field and lab samples of the soil beneath the removed rubble.	

Notes:

- Collected the four point GPS readings?

BRUNGE. THE BRIDGE HAS SINER WASHED
OUT & IS NO LONGER IN PLACE.

Rubble Pile Designation KY-16 DATE: 2-17-09

- 1. Are the rubble areas easily accessible?
 - Can the area be accessed by driving in a car?

Yes No

- Can rubble be picked up by hand (< 1 ft²)?

Yes No

2. Are there any physical characteristics associated with the rubble that pose obvious

hazards? If yes, describe below.

Yes No

3. Are there any markings on the concrete that indicate where it may have originated?

If yes, describe below.

Yes No

4. Are there any oil stains on the surface of the rubble?

Yes No

- 5. Is the rubble currently serving a beneficial function (e.g., stream bank stabilization)? Yes No If yes, describe below.
- .

Yes No

7. Collected the four point GPS readings?

Yes No

8. If rubble has been removed by a previous DOE maintenance action, is the soil underlying the rubble contaminated?

6. Does the radiological survey indicate readings greater than background?

- Does the soil underlying the rubble have oil staining?

Yes No

If yes, then collect field and lab samples.

- Is the Rad survey > background?

Yes No

If yes, then collect field and lab samples of the soil beneath the removed rubble.

- Collected the four point GPS readings?

Yes No

Notes:

DUE TO THE MINTER ICK STORM THE RUBBLE PILE WAS NOT SURVEYED OVERHEAD LIMBS AND/DIR DOWNED TREES POSE HEALTH & SAFETY CONCERNS, THE DEBRIS MILL HAVE TO BE REMOVED TO ALLOW FOR SAFE ACCUESS.

Rubble Pile Designation _	KY-16
_	3/17/09

1.	Are the rubble areas easily accessible?	
	- Can the area be accessed by driving in a car?	Yes No
	- Can rubble be picked up by hand (< 1 ft ²)?	Yes (No)
2.	Are there any physical characteristics associated with the rubble that pose obvious	
	hazards? If yes, describe below.	Yes (No)
3.	Are there any markings on the concrete that indicate where it may have originated?	
	If yes, describe below.	Yes No
4.	Are there any oil stains on the surface of the rubble?	Yes (No)
5.	Is the rubble currently serving a beneficial function (e.g., stream bank stabilization)?	Yes (No)
	If yes, describe below.	
6.	Does the radiological survey indicate readings greater than background?	Yes No
7.	Collected the four point GPS readings?	Yes No
8.	If rubble has been removed by a previous DOE maintenance action, is the soil	(4 (2))
	underlying the rubble contaminated?	(100)
	- Does the soil underlying the rubble have oil staining?	Yes No
	If yes, then collect field and lab samples.	
	- Is the Rad survey > background?	Yes No
	If yes, then collect field and lab samples of the soil beneath the removed rubble.	
	- Collected the four point GPS readings?	Yes No
No	tes:	
N	SPAR	

Rubble Pile Designation _ DATE: 2-17-00 1. Are the rubble areas easily accessible? Yes No - Can the area be accessed by driving in a car? Yes No - Can rubble be picked up by hand (< 1 ft²)? 2. Are there any physical characteristics associated with the rubble that pose obvious Yes No hazards? If yes, describe below. 3. Are there any markings on the concrete that indicate where it may have originated? Yes No If yes, describe below. Yes No 4. Are there any oil stains on the surface of the rubble? 5. Is the rubble currently serving a beneficial function (e.g., stream bank stabilization)? Yes No

6. Does the radiological survey indicate readings greater than background?

Yes No

7. Collected the four point GPS readings?

If yes, describe below.

Yes No

8. If rubble has been removed by a previous DOE maintenance action, is the soil underlying the rubble contaminated?

- Does the soil underlying the rubble have oil staining?

Yes No

If yes, then collect field and lab samples.

- Is the Rad survey > background?

Yes No

If yes, then collect field and lab samples of the soil beneath the removed rubble.

- Collected the four point GPS readings?

Yes No

Notes:

DUE TO THE MINTER ICE STORM THE RUBBLE
PILE WAS NOT SURVEYED OVERHEAD LIMBS
AND/DIR DOWNED TREES POSE HEALTH & SAFETY
CONCERNS. THE DEBRIS WILL HAVE TO BE REMOVED
TO ALLOW FOR SAFE ARRESS.

Rubble Pile Designation KY-17	
3.25-09	
1. Are the rubble areas easily accessible?	
- Can the area be accessed by driving in a car?	Yes No
- Can rubble be picked up by hand (< 1 ft ²)?	Yes No
2. Are there any physical characteristics associated with the rubble that pose obvious	
hazards? If yes, describe below.	Yes No
3. Are there any markings on the concrete that indicate where it may have originated	1?
If yes, describe below.	Yes (No
4. Are there any oil stains on the surface of the rubble?	Yes No
5. Is the rubble currently serving a beneficial function (e.g., stream bank stabilization)	n)? Yes No
If yes, describe below.	
6. Does the radiological survey indicate readings greater than background?	Yes No
7. Collected the four point GPS readings?	Yes No
8. If rubble has been removed by a previous DOE maintenance action, is the soil	(1/2)
underlying the rubble contaminated?	
- Does the soil underlying the rubble have oil staining?	Yes No
If yes, then collect field and lab samples.	
- Is the Rad survey > background?	Yes No
If yes, then collect field and lab samples of the soil beneath the removed rubble.	
- Collected the four point GPS readings?	Yes No
Notes:	
DONLY SURVEYED DEBVIS @ TOP OF CREE	KBANK,
UNABLIE TO GET to DEBVIS BY WATER	3urveyed
APPROX. 401/. OF KY-17. (2) POTENTIA	BBE

CONSIDERED BANK STABILIZATION.

Rubble Pile Designation KY-18 DATE: 2-12-09

1.	Are the rubble areas easily accessible?		
	- Can the area be accessed by driving in a car?	Yes	No
	- Can rubble be picked up by hand (< 1 ft ²)?	Yes	(No)
2.	Are there any physical characteristics associated with the rubble that pose obvious	(1)	
	hazards? If yes, describe below.	Wes	No
3.	Are there any markings on the concrete that indicate where it may have originated	?	\
	If yes, describe below.	Yes	(10)
4.	Are there any oil stains on the surface of the rubble?	Yes	No)
5.	Is the rubble currently serving a beneficial function (e.g., stream bank stabilization	1)? (Yes	No
	If yes, describe below.		
6.	Does the radiological survey indicate readings greater than background?	Yes	(No)
7.	Collected the four point GPS readings?	Yes	No
8.	If rubble has been removed by a previous DOE maintenance action, is the soil	NO	>
	underlying the rubble contaminated?		
	- Does the soil underlying the rubble have oil staining?	Yes	No
	If yes, then collect field and lab samples.		
	- Is the Rad survey > background?	Yes	No
	If yes, then collect field and lab samples of the soil beneath the removed rubble.		
	- Collected the four point GPS readings?	Yes	No
			•

Notes:

OCONOTER PIECES OF CONCRETE LOCATED ON OVERY BANK. WHER IN CRECK & UNABLE to Survey 100% OF EXPOSED CONSIDERED AS BANK STABILIZATION.

Rı	Rubble Pile Designation KY-19				
DA	STE! 2-17-09				
1.	Are the rubble areas easily accessible?				
	- Can the area be accessed by driving in a car?	Yes	No		
	- Can rubble be picked up by hand (< 1 ft ²)?	Yes	No		
2.	Are there any physical characteristics associated with the rubble that pose obvious				
	hazards? If yes, describe below.	Yes	No		
3.	Are there any markings on the concrete that indicate where it may have originated?				
	If yes, describe below.	Yes	No		
4.	Are there any oil stains on the surface of the rubble?	Yes	No		
5.	Is the rubble currently serving a beneficial function (e.g., stream bank stabilization)?	Yes	No		
	If yes, describe below.				
6.	Does the radiological survey indicate readings greater than background?	Yes	No		
7.	Collected the four point GPS readings?	Yes	No		
8.	If rubble has been removed by a previous DOE maintenance action, is the soil				
	underlying the rubble contaminated?				
	- Does the soil underlying the rubble have oil staining?	Yes	No		
	If yes, then collect field and lab samples.				
	- Is the Rad survey > background?	Yes	No		
	If yes, then collect field and lab samples of the soil beneath the removed rubble.				
	- Collected the four point GPS readings?	Yes	No		
No	tes:				

DUE TO THE MINTER ICK STORM THE RUBBLE PILE WAS NOT SURVEYED OVERHEAD LIMBS AND/DIZ DOWNED TREES POSE HEALTH & SAFETY CONCERNS. THE DEBRIS WILL HAVE TO BE REMOVED TO ALLOW FOR SAFE ACCUESS.

Rubble Pile Designation KY-19

		3.25-09
	1.	Are the rubble areas easily accessible?
		- Can the area be accessed by driving in a car?
		- Can rubble be picked up by hand (< 1 ft²)?
	2.	Are there any physical characteristics associated with the rubble that pose obvious
		hazards? If yes, describe below.
	3.	Are there any markings on the concrete that indicate where it may have originated?
		If yes, describe below.
	4.	Are there any oil stains on the surface of the rubble?
	5.	Is the rubble currently serving a beneficial function (e.g., stream bank stabilization)? Yes No
		If yes, describe below.
	6.	Does the radiological survey indicate readings greater than background? Yes
	7.	Collected the four point GPS readings?
	8.	If rubble has been removed by a previous DOE maintenance action, is the soil
		underlying the rubble contaminated?
		- Does the soil underlying the rubble have oil staining? Yes No
		If yes, then collect field and lab samples.
		- Is the Rad survey > background? Yes No
		If yes, then collect field and lab samples of the soil beneath the removed rubble.
		- Collected the four point GPS readings? Yes No
~	No	tes:
0	10	JLY ABLE TO SURVEY SOIL @ TOP OF CITCEK
5	3P	NK. DEBris LOCATED ON SIDE OF BANK of TOO
	3	teep incline to gain Access Collected GPS
	P	oints & Surveyed ground (2) Could BE
	Ci	NSIDERED BANK STABILIZATION.

R	Rubble Pile Designation KY-ZO	
Ĺ	DATE: 2-16-09	
1.	Are the rubble areas easily accessible?	
	- Can the area be accessed by driving in a car?	Ves No
	- Can rubble be picked up by hand (< 1 ft ²)?	Yes No
2.	Are there any physical characteristics associated with the rubble that pose obvious	
	hazards? If yes, describe below.	Ye No
3.	Are there any markings on the concrete that indicate where it may have originated?	
	If yes, describe below.	Yes (i)
4.	Are there any oil stains on the surface of the rubble?	Yes 🔞
5.	Is the rubble currently serving a beneficial function (e.g., stream bank stabilization)?	Yes No
	If yes, describe below.	6
6.	Does the radiological survey indicate readings greater than background?	Yes (I)
7.	Collected the four point GPS readings?	Yes No
8.	If rubble has been removed by a previous DOE maintenance action, is the soil	(10)
	underlying the rubble contaminated?	(100)
	- Does the soil underlying the rubble have oil staining?	Yes No
	If yes, then collect field and lab samples.	
	- Is the Rad survey > background?	es No
	If yes, then collect field and lab samples of the soil beneath the removed rubble.	
	- Collected the four point GPS readings?	Yes No
N	otes:	
-	RUBBAE used as BANK Stabilization can on	
1	get down BANK PROBLE GPS POINTS. CON REPS GPS WATER TO THE TOTAL TO THE TOTAL TO THE TOTAL TOT	and not
0	get down BANK ENBBLE	<i>(</i> **
3	DNLY ABLE to Rad Survey top 50% OF PU to steep Bank / water.	BBIL DUE
_	to stoop Bonk / water.	

Rubble Pile Designation KY-21 DATE: 2-19-09

D	ATE: 2-17-69	
1.	Are the rubble areas easily accessible?	
	- Can the area be accessed by driving in a car?	Yes No
	- Can rubble be picked up by hand (< 1 ft ²)?	Yes No
2.	Are there any physical characteristics associated with the rubble that pose obvious	
	hazards? If yes, describe below.	Yes No
3.	Are there any markings on the concrete that indicate where it may have originated?	
	If yes, describe below.	Yes No
4.	Are there any oil stains on the surface of the rubble? Refer from Pond	Yes (No
5.	Is the rubble currently serving a beneficial function (e.g., stream bank stabilization)?	(Pes No
	If yes, describe below.	3
6.	Does the radiological survey indicate readings greater than background?	Yes No
7.	Collected the four point GPS readings?	Yes No
8.	If rubble has been removed by a previous DOE maintenance action, is the soil	OID
	underlying the rubble contaminated?	
	- Does the soil underlying the rubble have oil staining?	Yes No
	If yes, then collect field and lab samples.	
	- Is the Rad survey > background?	Yes No
	If yes, then collect field and lab samples of the soil beneath the removed rubble.	
	- Collected the four point GPS readings?	Yes No
No P	tes: Le used as Refention Pord BHNK Stabinization	2. Can o

Pice used as Reference Yord BHNK Stabilization. (AN BALLY

QUESS the top portion DUE to steep FUCLINE & Water

Bank too Steep to get 4 gps points

(3) Unable to RAD SURVEY 100.1. of Rubble Due to Steep Burk/water.

ONLY Surveyed top HART (50.1.)

Rubble Pile Designation KY-23 DATE: 2-19-09

- 1. Are the rubble areas easily accessible?
 - Can the area be accessed by driving in a car?

Yes No

- Can rubble be picked up by hand (< 1 ft²)?

Yes No

2. Are there any physical characteristics associated with the rubble that pose obvious

hazards? If yes, describe below.

Yes No

3. Are there any markings on the concrete that indicate where it may have originated?

If yes, describe below.

Yes No

4. Are there any oil stains on the surface of the rubble?

Yes No

- 5. Is the rubble currently serving a beneficial function (e.g., stream bank stabilization)? Yes No If yes, describe below.
- 6. Does the radiological survey indicate readings greater than background?

Yes No

7. Collected the four point GPS readings?

Yes No

8. If rubble has been removed by a previous DOE maintenance action, is the soil underlying the rubble contaminated?

underlying the tubble containmated.

- Does the soil underlying the rubble have oil staining?

Yes No

If yes, then collect field and lab samples.

- Is the Rad survey > background?

Yes No

If yes, then collect field and lab samples of the soil beneath the removed rubble.

- Collected the four point GPS readings?

Yes No

Notes:

DUE TO THE MINTER ICE STORM THE RUBLE
PILE WAS NOT SURVEYED OVERHEAD LIMBS
AND/DIR DOWNED TREES POSE HEALTH & SAFETY
CONCERNS, THE DEBRIS WILL HAVE TO BE REMOVED
TO ALLOW FOR SAFE ACCESS.

R	abble Pile Designation 14-73 3/13/09	
1.	Are the rubble areas easily accessible?	
	- Can the area be accessed by driving in a car?	
	- Can rubble be picked up by hand (< 1 ft²)? Yes No	
2,	Are there any physical characteristics associated with the rubble that pose obvious	
	hazards? If yes, describe below.	
3.	Are there any markings on the concrete that indicate where it may have originated?	
	If yes, describe below.	
4.	Are there any oil stains on the surface of the rubble?	
5.	Is the rubble currently serving a beneficial function (e.g., stream bank stabilization)? Yes No	
	If yes, describe below.	
6.	Does the radiological survey indicate readings greater than background? Yes No	
7.	Collected the four point GPS readings? Yes No	
8.	If rubble has been removed by a previous DOE maintenance action, is the soil	
	underlying the rubble contaminated?	
	- Does the soil underlying the rubble have oil staining? Yes No	
	If yes, then collect field and lab samples.	
	- Is the Rad survey > background? Yes No	
	If yes, then collect field and lab samples of the soil beneath the removed rubble.	
	- Collected the four point GPS readings?	
Not	es:	
21	JUVENT BUNEA AND IN USE. ONLY HAVE	
12	NIS EXCERT .	Transaction of the same

Rubble Pile Designation KY-Z4

DAIR!		1-0	
	*		0.200

1.	Are the	rubble	areas	easily	accessible?
----	---------	--------	-------	--------	-------------

- Can the area be accessed by driving in a car?

Yes No

- Can rubble be picked up by hand (< 1 ft²)?

Yes No

2. Are there any physical characteristics associated with the rubble that pose obvious hazards? If yes, describe below.

Yes No

3. Are there any markings on the concrete that indicate where it may have originated?

If yes, describe below.

Yes No

4. Are there any oil stains on the surface of the rubble?

Yes No

5. Is the rubble currently serving a beneficial function (e.g., stream bank stabilization)? Yes No If yes, describe below.

6. Does the radiological survey indicate readings greater than background?

Yes No

7. Collected the four point GPS readings?

Yes No

8. If rubble has been removed by a previous DOE maintenance action, is the soil underlying the rubble contaminated?

- Does the soil underlying the rubble have oil staining?

Yes No

If yes, then collect field and lab samples.

- Is the Rad survey > background?

Yes No

If yes, then collect field and lab samples of the soil beneath the removed rubble.

- Collected the four point GPS readings?

Yes No

Notes:

DUE TO THE MINTER ICE STORM THE RUBBLE
PILE WAS NOT SURVEYED OVERHEAD LIMBS
AND/DIR DOWNED TREES POSE HEALTH & SAFETY
CONCERNS, THE DEBRIS WILL HAVE TO BE REMOVED
TO ALLOW FOR SAFE AGOESS.

A-16

Rubble Pile Designation K1-24 3-23-09

1.	Are the rubble areas easily accessible?	
	- Can the area be accessed by driving in a car?	Yes No
	- Can rubble be picked up by hand (< 1 ft ²)?	Yes No
2.	Are there any physical characteristics associated with the rubble that pose obvious	
	hazards? If yes, describe below.	Yes No
3.	Are there any markings on the concrete that indicate where it may have originated?	
	If yes, describe below.	Yes No
4.	Are there any oil stains on the surface of the rubble?	Yes No
5.	Is the rubble currently serving a beneficial function (e.g., stream bank stabilization)	? Yes No
	If yes, describe below.	
6.	Does the radiological survey indicate readings greater than background?	Yes No
7.	Collected the four point GPS readings?	Yes No
8.	If rubble has been removed by a previous DOE maintenance action, is the soil	(ho)
	underlying the rubble contaminated?	
	- Does the soil underlying the rubble have oil staining?	Yes No
	If yes, then collect field and lab samples.	
	- Is the Rad survey > background?	Yes No
	If yes, then collect field and lab samples of the soil beneath the removed rubble.	
	- Collected the four point GPS readings?	Yes No
No	otes:	
701	1946 . THE STORY HOLE HAS FOLIAN	PN ON

OF THE DRUMS. POTENTIAL ASBESTOS CONTAINING MATERIAL IDENTIFIED IN the Bunker/DEBris 2 ONE set (4 Drums) OF Drums is Shrinkwrapped. The Marking is "FORMULA 480 LIQUID CLAY Concrete" ONE SINGLE Drum But Drum Woil ON Label probably this oil.

Note: 20 Drums IDENTIFIED PORTIONS (351) APP The Drums Surveyed. 16 Drums ASSESTABLE

Rubble Pile Designation KY-Z5 DATE! 1. Are the rubble areas easily accessible? - Can the area be accessed by driving in a car? - Can rubble be picked up by hand (< 1 ft²)? 2. Are there any physical characteristics associated with the rubble that pose obvious (Yes') No hazards? If yes, describe below. 3. Are there any markings on the concrete that indicate where it may have originated? If yes, describe below. 4. Are there any oil stains on the surface of the rubble? 5. Is the rubble currently serving a beneficial function (e.g., stream bank stabilization)? Yes (No) If yes, describe below. Does the radiological survey indicate readings greater than background? Collected the four point GPS readings? If rubble has been removed by a previous DOE maintenance action, is the soil underlying the rubble contaminated? Yes No - Does the soil underlying the rubble have oil staining? If yes, then collect field and lab samples. Yes No - Is the Rad survey > background? If yes, then collect field and lab samples of the soil beneath the removed rubble. Yes No - Collected the four point GPS readings? Notes: OSLIPS/Trips/FAUS NOTE: RUBBLE (DEBNS) Located IN ABANDONA OPEN TOP BUNKER. NOTE: Ki-25 is Lucated in Bunker in Bouldry

Rubble Pile Designation KY-ZO DATE: Z-ZS-O9

1.	Are the rubble areas easily accessible?	①	
	- Can the area be accessed by driving in a car?	Yes No ,	
	- Can rubble be picked up by hand (< 1 ft ²)?	Yes No	
2.	Are there any physical characteristics associated with the rubble that pose obvious		
	hazards? If yes, describe below.	Yes No	
3.	Are there any markings on the concrete that indicate where it may have originated	?	
	If yes, describe below.	Yes No	
4.	Are there any oil stains on the surface of the rubble?	Yes No	
5.	Is the rubble currently serving a beneficial function (e.g., stream bank stabilization	n)? Yes No	
	If yes, describe below.		
6.	Does the radiological survey indicate readings greater than background?	Yes (No)	
7.	Collected the four point GPS readings?	Yes No	
8.	If rubble has been removed by a previous DOE maintenance action, is the soil	110	
	underlying the rubble contaminated?		
	- Does the soil underlying the rubble have oil staining?	Yes No	
	If yes, then collect field and lab samples.		
	- Is the Rad survey > background?	Yes No	
	If yes, then collect field and lab samples of the soil beneath the removed rubble.		
	- Collected the four point GPS readings?	Yes No	
No	otes:	1.	0.000
0	HAVE TO GO ONTO TWA PROPERTY (I WARD GATE) to GET to 12Ubble PILE.	.e., throug	1
6	uard gate) to GET to Rubble Pict.		_

Rubble Pile Designation KY-Z7 2-19-09 1. Are the rubble areas easily accessible? - Can the area be accessed by driving in a car? - Can rubble be picked up by hand ($< 1 \text{ ft}^2$)? 2. Are there any physical characteristics associated with the rubble that pose obvious hazards? If yes, describe below. 3. Are there any markings on the concrete that indicate where it may have originated? If yes, describe below. 4. Are there any oil stains on the surface of the rubble? 5. Is the rubble currently serving a beneficial function (e.g., stream bank stabilization)? Yes If yes, describe below. Does the radiological survey indicate readings greater than background? Collected the four point GPS readings? If rubble has been removed by a previous DOE maintenance action, is the soil underlying the rubble contaminated? - Does the soil underlying the rubble have oil staining? es No If yes, then collect field and lab samples. Yes - Is the Rad survey > background? If yes, then collect field and lab samples of the soil beneath the removed rubble. - Collected the four point GPS readings?

Notes:

Rubble Pile Designation KY-3| DATE: 2-19-09

OF	STR: 2-1-1-01		
1.	Are the rubble areas easily accessible?		
	- Can the area be accessed by driving in a car?	Yes	No
	- Can rubble be picked up by hand (< 1 ft ²)?	Yes	No
2.	Are there any physical characteristics associated with the rubble that pose obvious		
	hazards? If yes, describe below.	Yes	No
3.	Are there any markings on the concrete that indicate where it may have originated?		
	If yes, describe below.	Yes	No
4.	Are there any oil stains on the surface of the rubble?	Yes	No
5.	Is the rubble currently serving a beneficial function (e.g., stream bank stabilization)?	Yes	No
	If yes, describe below.		
6.	Does the radiological survey indicate readings greater than background?	Yes	No
7.	Collected the four point GPS readings?	Yes	No
8.	If rubble has been removed by a previous DOE maintenance action, is the soil		
	underlying the rubble contaminated?		
	- Does the soil underlying the rubble have oil staining?	Yes	No
	If yes, then collect field and lab samples.		
	- Is the Rad survey > background?	Yes	No
,	If yes, then collect field and lab samples of the soil beneath the removed rubble.		
	- Collected the four point GPS readings?	Yes	No

Notes:

DUE TO THE MINTER ICE STORM THE RUBLE
PILE WAS NOT SURVEYED OVERHEAD LIMBS
AND/DIR DOWNED TREES POSE HEALTH & SAFETY
CONCERNS, THE DEBRIS WILL HAVE TO BE REMOVED
TO ALLOW FOR SAFE ARCESS,

Rubble Pile Designation	KY-31
	3-17-09
	41.0

	3-17-09	
1.	Are the rubble areas easily accessible?	
	- Can the area be accessed by driving in a car?	Yes No
	- Can rubble be picked up by hand (< 1 ft ²)?	Yes No
2.	Are there any physical characteristics associated with the rubble that pose obvious	
	hazards? If yes, describe below.	Yes No
3.	Are there any markings on the concrete that indicate where it may have originated?	
	If yes, describe below.	Yes No
4.	Are there any oil stains on the surface of the rubble?	Yes No
5.	Is the rubble currently serving a beneficial function (e.g., stream bank stabilization)	? Yes No
	If yes, describe below.	
6.	Does the radiological survey indicate readings greater than background?	Yes No
7.	Collected the four point GPS readings?	Yes No
8.	If rubble has been removed by a previous DOE maintenance action, is the soil	(NO)
	underlying the rubble contaminated?	
	- Does the soil underlying the rubble have oil staining?	Yes No
	If yes, then collect field and lab samples.	
	- Is the Rad survey > background?	Yes Wo
	If yes, then collect field and lab samples of the soil beneath the removed rubble.	
	- Collected the four point GPS readings?	Yes-No
No	otes:	
9	THE TEAM SURVEYED the Rubble Pice	that

THE TEAM SURVEYED the KUDDLE FILE THAT CLOSELY MATCHED The Appendix C DESCRIPTION, Note that there is Rubble scattered Throughout the AREA.

Rubble Pile Designation KY-33 DATE: 2-23-09

1.	Are the rubble areas easily accessible?	
	- Can the area be accessed by driving in a car?	Yes No
	- Can rubble be picked up by hand (< 1 ft ²)?	Yes No
2.	Are there any physical characteristics associated with the rubble that pose obvious	
	hazards? If yes, describe below.	Yes No
3.	Are there any markings on the concrete that indicate where it may have originated?	
	If yes, describe below.	Yes No
4.	Are there any oil stains on the surface of the rubble?	Yes No
5.	Is the rubble currently serving a beneficial function (e.g., stream bank stabilization)?	Yes No
	If yes, describe below.	
6.	Does the radiological survey indicate readings greater than background?	Yes No
7.	Collected the four point GPS readings?	Yes No
8.	If rubble has been removed by a previous DOE maintenance action, is the soil	(NO.)
•	underlying the rubble contaminated?	
	- Does the soil underlying the rubble have oil staining?	Yes No
	If yes, then collect field and lab samples.	
	- Is the Rad survey > background?	Yes No
	If yes, then collect field and lab samples of the soil beneath the removed rubble.	
	- Collected the four point GPS readings?	Yes No
No	tes:	

NOTE: ONLY FORNTIFIED CONCRETE CULVERT, YNABLE
TO FIND CONCRETE DEBRIS THAT WAS IN THE DESCRIPTION
IN APP C. TABLIE NOTE: SURVEYED 100% OF
EXPOSED AREA ON CULVERT

Rubble Pile SAP Field Checklist Rubble Pile Designation <u>KY - 34</u> DATE: 2-23-09 1. Are the rubble areas easily accessible? - Can the area be accessed by driving in a car? - Can rubble be picked up by hand (< 1 ft²)? 2. Are there any physical characteristics associated with the rubble that pose obvious hazards? If yes, describe below. 3. Are there any markings on the concrete that indicate where it may have originated? Yes No If yes, describe below. 4. Are there any oil stains on the surface of the rubble? Yes 5. Is the rubble currently serving a beneficial function (e.g., stream bank stabilization)? If yes, describe below. Does the radiological survey indicate readings greater than background? Collected the four point GPS readings? If rubble has been removed by a previous DOE maintenance action, is the soil underlying the rubble contaminated? No - Does the soil underlying the rubble have oil staining? If yes, then collect field and lab samples. Is the Rad survey > background? If yes, then collect field and lab samples of the soil beneath the removed rubble. Yes/No - Collected the four point GPS readings? Notes: DON STEEP DITCH BANK, ON BOTH

EMBS DOWN OVER PORTIONS OF THE RUBBLE.

(2) DEBTIS ON BANK OF STREAM AND COULD be CONSIDERED AS
BANK STABILIZATION

(3) ONLY ABLE TO SURVEY APPROX. 70% OF the Rubble

Rubble Pile Designation KY-36 BWMA 2-25-09

1.	Are the rubble areas easily accessible?	\sim
	- Can the area be accessed by driving in a car?	Yes No
	- Can rubble be picked up by hand (< 1 ft ²)?	Yes (No)
2.	Are there any physical characteristics associated with the rubble that pose obvious	
	hazards? If yes, describe below.	Yes No
3.	Are there any markings on the concrete that indicate where it may have originated?	\sim
	If yes, describe below.	Yes No
4.	Are there any oil stains on the surface of the rubble?	Yes No
5.	Is the rubble currently serving a beneficial function (e.g., stream bank stabilization)?	Yes No
	If yes, describe below. CAKE BANK Stabilization	,
6.	Does the radiological survey indicate readings greater than background?	Yes No
7.	Collected the four point GPS readings?	(Yes)No
8.	If rubble has been removed by a previous DOE maintenance action, is the soil	(NO)
	underlying the rubble contaminated?	
	- Does the soil underlying the rubble have oil staining?	Yes No
	If yes, then collect field and lab samples.	
	- Is the Rad survey > background?	Yes No
	If yes, then collect field and lab samples of the soil beneath the removed rubble.	
	- Collected the four point GPS readings?	Yes No
No	otes:	
1	UNEVER WALKING. LAKE BANK STABILIZATION	Y
		· <u> </u>
S		

Rubble Pile	Designation	KY-38	RMWY
~ 1 1			

D	ATE: 2-18-09	
1.	Are the rubble areas easily accessible?	
	- Can the area be accessed by driving in a car?	Yes No
	- Can rubble be picked up by hand (< 1 ft²)?	Yes No
2.	Are there any physical characteristics associated with the rubble that pose obvious	
	hazards? If yes, describe below.	Yes (No)
3.	Are there any markings on the concrete that indicate where it may have originated?	
	If yes, describe below.	Yes No
4.	Are there any oil stains on the surface of the rubble?	Yes No
5.	Is the rubble currently serving a beneficial function (e.g., stream bank stabilization)?	Yes No
	If yes, describe below.	
6.	Does the radiological survey indicate readings greater than background?	Yes No
7.	Collected the four point GPS readings?	Yes No
8.	If rubble has been removed by a previous DOE maintenance action, is the soil	1005
	underlying the rubble contaminated?	NO)
	- Does the soil underlying the rubble have oil staining?	Yes No
	If yes, then collect field and lab samples.	
	- Is the Rad survey > background?	Yes No
	If yes, then collect field and lab samples of the soil beneath the removed rubble.	
	- Collected the four point GPS readings?	Yes No
n.T	Annual Control of the	

NOTE: The DESCRIPTION SAYS H' X5' X1', There were only 2 PIECES OF RUBBLE FRENTIA BY COVERING AN AMEA OF APPROX. & le SF.

Rubble Pile Designation KY-39 BWMA DATE: 2-18.09

1. Are the rubble areas easily accessible?

	- Can the area be accessed by driving in a car?	(Yes) No		
	- Can rubble be picked up by hand (< 1 ft ²)?	Yes No		
2.	Are there any physical characteristics associated with the rubble that pose obvious			
	hazards? If yes, describe below.	Yes No		
3.	Are there any markings on the concrete that indicate where it may have originated?			
	If yes, describe below.	Yes No		
4.	Are there any oil stains on the surface of the rubble?	Yes (No		
5.	Is the rubble currently serving a beneficial function (e.g., stream bank stabilization)?	Yes (No)		
	If yes, describe below.	, * '		
6.	Does the radiological survey indicate readings greater than background?	Yes No		
7.	Collected the four point GPS readings?	Yes No		
8.	If rubble has been removed by a previous DOE maintenance action, is the soil	16		
	underlying the rubble contaminated?			
	- Does the soil underlying the rubble have oil staining?	Yes No		
	If yes, then collect field and lab samples.			
	- Is the Rad survey > background?	Yes No		
	If yes, then collect field and lab samples of the soil beneath the removed rubble.			
	- Collected the four point GPS readings?	Yes No		
Not				
)9	BOIL (3Pt) Around Rubble had Readings ABOVE	BACKGROUND		
DA	CKGYOUND IS 7,000 DPM. RIEADINGS REACHED UP to 12	2,000 DPM		
see	e Rad Supervisor email 2/24/09 as readings are in CPM an	7		

Rubble Pile Designation KY-4 DATE: 2-24-09

119 119		
1.	Are the rubble areas easily accessible?	
	- Can the area be accessed by driving in a car?	(Yes No
	- Can rubble be picked up by hand (< 1 ft ²)?	Yes 🐿
2.	Are there any physical characteristics associated with the rubble that pose obvious	
	hazards? If yes, describe below.	(Yes) No
3.	Are there any markings on the concrete that indicate where it may have originated?	
	If yes, describe below.	Yes (No
4.	Are there any oil stains on the surface of the rubble?	Yes No
5.	Is the rubble currently serving a beneficial function (e.g., stream bank stabilization)	(es) No
	If yes, describe below. Rubble (concrete) LINING ONE BANK O	of LAKE
6.	Does the radiological survey indicate readings greater than background?	Yes No
7.	Collected the four point GPS readings?	Yes No
8.	If rubble has been removed by a previous DOE maintenance action, is the soil	(1)
	underlying the rubble contaminated?	(100)
	- Does the soil underlying the rubble have oil staining?	Yes No
	If yes, then collect field and lab samples.	
2	- Is the Rad survey > background?	Yes No
	If yes, then collect field and lab samples of the soil beneath the removed rubble.	
	- Collected the four point GPS readings?	Yes No
No	tes:	
Zu	bble BRING USED AS LAKE BANK STABILIZATIO	N. THER

A STERP DECLINE. SHOULD HAVE NO PROBLEM REMOVING DEBYSS
WITH EQUIPMENT.

(2) UNARLE to get 4 points DUE to WHTER. ALSO, UNABLE to sear 3' DUE to water

Rubble Pile Designation KY-42 BWMA 2-24-09

1.	Are the rubble areas easily accessible?	÷
	- Can the area be accessed by driving in a car?	Yes No
	- Can rubble be picked up by hand (< 1 ft²)?	Yes (No)
2.	Are there any physical characteristics associated with the rubble that pose obvious	
	hazards? If yes, describe below.	Yes No
3.	Are there any markings on the concrete that indicate where it may have originated?	
	If yes, describe below.	Yes (No)
4.	Are there any oil stains on the surface of the rubble?	Yes No
5.	Is the rubble currently serving a beneficial function (e.g., stream bank stabilization)?	Yes (No)
	If yes, describe below.	44000
6.	Does the radiological survey indicate readings greater than background?	Yes No
7.	Collected the four point GPS readings?	Yes No
8.	If rubble has been removed by a previous DOE maintenance action, is the soil	
	underlying the rubble contaminated?	
	- Does the soil underlying the rubble have oil staining?	Yes No
	If yes, then collect field and lab samples.	
	- Is the Rad survey > background?	Yes No
	If yes, then collect field and lab samples of the soil beneath the removed rubble.	The state of the s
	- Collected the four point GPS readings?	Yes/No
No	tes:	the larger black or is que global of the housement
	SEVERZAL LIMES ON GROUND IN AR	The second second
Spirit Anna Pale	T TOUGH TO WALL EQUIPMENT WILL	HAVE NO
Santa Santa	DELEM METTING TO RUBBUE PILE.	Santa Caraca Car

Rubble Pile Designation KY-43 DATE: 2-24-09

- 1. Are the rubble areas easily accessible?
 - Can the area be accessed by driving in a car?

Yes No

- Can rubble be picked up by hand (< 1 ft²)?

Yes No

2. Are there any physical characteristics associated with the rubble that pose obvious

hazards? If yes, describe below.

Yes No

3. Are there any markings on the concrete that indicate where it may have originated?

If yes, describe below.

Yes No

4. Are there any oil stains on the surface of the rubble?

Yes No

5. Is the rubble currently serving a beneficial function (e.g., stream bank stabilization)? Yes No If yes, describe below.

6. Does the radiological survey indicate readings greater than background?

Yes No

7. Collected the four point GPS readings?

Yes No

8. If rubble has been removed by a previous DOE maintenance action, is the soil underlying the rubble contaminated?

- Does the soil underlying the rubble have oil staining?

Yes No

If yes, then collect field and lab samples.

- Is the Rad survey > background?

Yes No

If yes, then collect field and lab samples of the soil beneath the removed rubble.

- Collected the four point GPS readings?

Yes No

Notes:

DUE TO THE WINTER ICK STORM THE RUBBLE PILE WAS NOT SURVEYED OVERHEAD LIMBS AND/DIR DOWNED TREES POSE HEALTH & SAFETY CONCERNS, THE DEBRIS WILL HAVE TO BE REMOVED TO ALLOW FOR SAFE AROSESS.

	rabbie i ile bita a leta Cheenise					
Rubble Pile Designation <u>KY-43 BWIMA</u>						
	3-3-09					
1,	Are the rubble areas easily accessible?					
	- Can the area be accessed by driving in a car?					
	- Can rubble be picked up by hand (< 1 ft²)? Yes No					
2.	Are there any physical characteristics associated with the rubble that pose obvious					
	hazards? If yes, describe below.					
3.	Are there any markings on the concrete that indicate where it may have originated?					
	If yes, describe below.					
4,	Are there any oil stains on the surface of the rubble? Yes No					
5.	Is the rubble currently serving a beneficial function (e.g., stream bank stabilization)? Yes No					
	If yes, describe below.					
6.	Does the radiological survey indicate readings greater than background?					
7.	Collected the four point GPS readings? Yes No					
8.	If rubble has been removed by a previous DOE maintenance action, is the soil					
	underlying the rubble contaminated?					
	- Does the soil underlying the rubble have oil staining? Yes No					
	If yes, then collect field and lab samples.					
	- Is the Rad survey > background?					
	If yes, then collect field and lab samples of the soil beneath the removed rubble.					
	- Collected the four point GPS readings? Yes No					
	tes:					
1	ubble located in onea w/Steep Bank. Whiking					
Alexander of the second	Azard, Eourphent will have no prosiem					
	- Collected the four point GPS readings? Yes No					

REMoving Rubble.

Rubble Pile Designation KY-44 BWMA 2-25-09

	1.	Are the rubble areas easily accessible?					
	*	- Can the area be accessed by driving in a car?					
		- Can rubble be picked up by hand (< 1 ft²)?					
	2.	Are there any physical characteristics associated with the rubble that pose obvious					
		hazards? If yes, describe below.					
	3.	Are there any markings on the concrete that indicate where it may have originated?					
		If yes, describe below.					
	4.	Are there any oil stains on the surface of the rubble? Yes No					
	5.	Is the rubble currently serving a beneficial function (e.g., stream bank stabilization)? Yes No					
		If yes, describe below Could Be creek 5-tab. Is Located in creek And on Bounk Does the radiological survey indicate readings greater than background? Yes No					
	6.	Does the radiological survey indicate readings greater than background? Yes No					
	7.	Collected the four point GPS readings?					
	8.	If rubble has been removed by a previous DOE maintenance action, is the soil					
		underlying the rubble contaminated?					
		- Does the soil underlying the rubble have oil staining?					
		If yes, then collect field and lab samples.					
		- Is the Rad survey > background? Yes No					
		If yes, then collect field and lab samples of the soil beneath the removed rubble.					
		- Collected the four point GPS readings?					
	No						
(2	RUNNING Creek, when originally identified creek					
	WAS Dry. Only Surveyed part of fire but to knowing						
	110	and and a got I am must					

Rubble Pile Designation KY -45

	None	
No	tes:	
	- Collected the four point GPS readings?	Yes No
	If yes, then collect field and lab samples of the soil beneath the removed rubble.	
	- Is the Rad survey > background?	Yes No
	If yes, then collect field and lab samples.	
	- Does the soil underlying the rubble have oil staining?	Yes No
	underlying the rubble contaminated?	7
8.	If rubble has been removed by a previous DOE maintenance action, is the soil	(NO)
7.	Collected the four point GPS readings?	Yes No
6.	Does the radiological survey indicate readings greater than background?	Yes 10
	If yes, describe below.	
5.	Is the rubble currently serving a beneficial function (e.g., stream bank stabilization)?	Yes Ю
4.	Are there any oil stains on the surface of the rubble?	Yes 10
	If yes, describe below.	Yes 😡
3.	Are there any markings on the concrete that indicate where it may have originated?	
	hazards? If yes, describe below.	Yes No
2.	Are there any physical characteristics associated with the rubble that pose obvious	9
	- Can rubble be picked up by hand (< 1 ft ²)?	Yes 슚
	- Can the area be accessed by driving in a car?	No No
1.	Are the rubble areas easily accessible?	
V.	DATE: 2-24-69	

Rubble Pile Designation KY-40 BWMA 2-25-09

1.	Are the rubble areas easily accessible?	522			
	- Can the area be accessed by driving in a car?	Yes No			
	- Can rubble be picked up by hand (< 1 ft ²)?	Yes No			
2.	Are there any physical characteristics associated with the rubble that pose obvious	S			
	hazards? If yes, describe below.	Yes (No			
3.	Are there any markings on the concrete that indicate where it may have originated	1?			
	If yes, describe below.	Yes No			
4.	Are there any oil stains on the surface of the rubble?	Yes No			
5.	Is the rubble currently serving a beneficial function (e.g., stream bank stabilization	n)? Yes No			
	If yes, describe below.				
6.	Does the radiological survey indicate readings greater than background?	Yes No			
7.	Collected the four point GPS readings?	Yes No			
8.	If rubble has been removed by a previous DOE maintenance action, is the soil	(COL)			
	underlying the rubble contaminated?				
	- Does the soil underlying the rubble have oil staining?	Yes No			
	If yes, then collect field and lab samples.				
	- Is the Rad survey > background?	Yes No			
	If yes, then collect field and lab samples of the soil beneath the removed rubble.				
	- Collected the four point GPS readings?	Yes No			
No	tes:				
NONE					

Rubble Pile Designation KY-47 BWMA DATE: 2-25-09

1.	Are the rubble areas easily accessible?		
	- Can the area be accessed by driving in a car?	Yes	No
	- Can rubble be picked up by hand (< 1 ft ²)?	Yes	No
2.	Are there any physical characteristics associated with the rubble that pose obvious		
	hazards? If yes, describe below.	Yes	No
3.	Are there any markings on the concrete that indicate where it may have originated?		
	If yes, describe below.	Yes	No
4.	Are there any oil stains on the surface of the rubble?	Yes	No
5.	Is the rubble currently serving a beneficial function (e.g., stream bank stabilization)?	Yes	No
	If yes, describe below.		
6.	Does the radiological survey indicate readings greater than background?	Yes	No
7.	Collected the four point GPS readings?	Yes	No
8.	If rubble has been removed by a previous DOE maintenance action, is the soil		
	underlying the rubble contaminated?		
	- Does the soil underlying the rubble have oil staining?	Yes	No
	If yes, then collect field and lab samples.		
	- Is the Rad survey > background?	Yes	No

If yes, then collect field and lab samples of the soil beneath the removed rubble.

- Collected the four point GPS readings?

Notes:

DUE TO THE MINTER ICE STORM THE RUBBLE PILE WAS NOT SURVEYED OVERHEAD LIMBS AND/DIR DOWNED TREES POSE HEALTH & SAFETY CONCERNS. THE DEBRIS WILL HAVE TO BE REMOVED TO ALLOW FOR SAFE ARCCESS.

Yes No

R	ubble Pile Designation	AMA	·
	3-3-09		
· ·	Are the rubble areas easily accessible?		
	- Can the area be accessed by driving in a car?		Yes No
	- Can rubble be picked up by hand (< 1 ft ²)?		Yes No
2.	Are there any physical characteristics associated w	ith the rubble that pose obvious	
	hazards? If yes, describe below.	<u>a</u>	Yes No
3.	Are there any markings on the concrete that indicate	te where it may have originated?	
	If yes, describe below.	•0 •-	Yes No
4,	Are there any oil stains on the surface of the rubble	?	Yes No
5.	Is the rubble currently serving a beneficial function	(e.g., stream bank stabilization)?	Yes No
	If yes, describe below.		
6.	Does the radiological survey indicate readings grea	ter than background?	Yes No
7.	Collected the four point GPS readings?	υ	Yes No
8.	If rubble has been removed by a previous DOE ma	intenance action, is the soil	(190)
	underlying the rubble contaminated?	The state of the s	IT .
	- Does the soil underlying the rubble have oil stain	ng?	Yes No
	If yes, then collect field and lab samples.		to produce the state of the sta
	- Is the Rad survey > background?		Yes No
	If yes, then collect field and lab samples of the soil	beneath the removed rubble.	
	- Collected the four point GPS readings?		Yes No
Not	tes:		
<u>S</u>	teep Bank, Sups/	MPS/ FALLS.	EDUIPIENT
1	ILL HAVE NO PROBLEM	REMOVING D	EBYIS_
	· · · · · · · · · · · · · · · · · · ·		

Rubble Pile Designation AE DATE: 2-12-09

- 1. Are the rubble areas easily accessible?
 - Can the area be accessed by driving in a car?

Yes No

- Can rubble be picked up by hand (< 1 ft²)?

Yes No

2. Are there any physical characteristics associated with the rubble that pose obvious

hazards? If yes, describe below.

Yes No

3. Are there any markings on the concrete that indicate where it may have originated?

If yes, describe below.

Yes No

4. Are there any oil stains on the surface of the rubble?

Yes No

5. Is the rubble currently serving a beneficial function (e.g., stream bank stabilization)? Yes No If yes, describe below.

6. Does the radiological survey indicate readings greater than background?

Yes No

7. Collected the four point GPS readings?

Yes No

8. If rubble has been removed by a previous DOE maintenance action, is the soil underlying the rubble contaminated?

- Does the soil underlying the rubble have oil staining?

Yes No

If yes, then collect field and lab samples.

- Is the Rad survey > background?

Yes No

If yes, then collect field and lab samples of the soil beneath the removed rubble.

- Collected the four point GPS readings?

Yes No

Notes:

DUE TO THE MINTER ICE STORM THE RUBBLE
PILE WAS NOT SURVEYED OVERHEAD LIMBS
AND/DIR DOWNED TREES POSE HEALTH & SAFETY
CONCERNS, THE DEBRIS WILL HAVE TO BE REMOVED
TO ALLOW FOR SAFE AGOESS.

R	Subble Pile Designation $\Box \Box \Box$	
1.	Are the rubble areas easily accessible?	
•		A Contraction of the Contraction
	- Can the area be accessed by driving in a car?	Yes No
	- Can rubble be picked up by hand (< 1 ft ²)?	Yes No
2.	Are there any physical characteristics associated with the rubble that pose obvious	
	hazards? If yes, describe below.	Yes No
3.	Are there any markings on the concrete that indicate where it may have originated?	
	If yes, describe below.	Yes No
4.	Are there any oil stains on the surface of the rubble?	Yes (No)
5.	Is the rubble currently serving a beneficial function (e.g., stream bank stabilization)?	res No
	If yes, describe below,	
6.	Does the radiological survey indicate readings greater than background?	(es No)
7.	Collected the four point GPS readings?	Yes No
8.	If rubble has been removed by a previous DOE maintenance action, is the soil	and the second s
	underlying the rubble contaminated?	(10)
	- Does the soil underlying the rubble have oil staining?	'es No
	If yes, then collect field and lab samples.	The state of the s
	- Is the Rad survey > background?	es No
	If yes, then collect field and lab samples of the soil beneath the removed rubble.	
	- Collected the four point GPS readings?	es No
Not	tes:	or the residence and the contract of the contr
C I	PUSHED FRUMS ONLY THING IDENTIFIED.	if there
رن	AS OF STREAM BANK IT IS CI	
	MOPER WATER:	The state of the s

Rubble Pile Designation BH DATE: 2-12-09

- 1. Are the rubble areas easily accessible?
 - Can the area be accessed by driving in a car?

Yes No

- Can rubble be picked up by hand (< 1 ft²)?

Yes No

2. Are there any physical characteristics associated with the rubble that pose obvious

hazards? If yes, describe below.

Yes No

3. Are there any markings on the concrete that indicate where it may have originated?

If yes, describe below.

Yes No

4. Are there any oil stains on the surface of the rubble?

Yes No

5. Is the rubble currently serving a beneficial function (e.g., stream bank stabilization)? Yes No If yes, describe below.

6. Does the radiological survey indicate readings greater than background?

Yes No

7. Collected the four point GPS readings?

Yes No

8. If rubble has been removed by a previous DOE maintenance action, is the soil underlying the rubble contaminated?

- Does the soil underlying the rubble have oil staining?

Yes No

If yes, then collect field and lab samples.

- Is the Rad survey > background?

Yes No

If yes, then collect field and lab samples of the soil beneath the removed rubble.

- Collected the four point GPS readings?

Yes No

Notes:

DUE TO THE MINTER ICE STORM THE RUBLE PILE WAS NOT SURVEYED OVERHEAD LIMBS AND/DIR DOWNED TREES POSE HEALTH & SAFET CONCERNS, THE DEBRIS WILL HAVE TO BE REMOVED TO ALLOW FOR SAFE ARRESS.

R	ubble Pile Designation 3/12/09	
1.	Are the rubble areas easily accessible?	in the second se
	- Can the area be accessed by driving in a car?	Yes No
	- Can rubble be picked up by hand (< 1 ft ²)?	Yes No
2.	Are there any physical characteristics associated with the rubble that pose obvious	
	hazards? If yes, describe below.	Yes No
3.	Are there any markings on the concrete that indicate where it may have originated?	
	If yes, describe below.	Yes(No)
4.	Are there any oil stains on the surface of the rubble?	Yes (No)
5.	Is the rubble currently serving a beneficial function (e.g., stream bank stabilization)?	Yes No
	If yes, describe below.	**************************************
6.	Does the radiological survey indicate readings greater than background?	Yes (No)
7.	Collected the four point GPS readings?	Yes No
8.	If rubble has been removed by a previous DOE maintenance action, is the soil	Tain I
	underlying the rubble contaminated?	
	- Does the soil underlying the rubble have oil staining?	Yes No
	If yes, then collect field and lab samples.	The work was the same of the s
	- Is the Rad survey > background?	Yes No
	If yes, then collect field and lab samples of the soil beneath the removed rubble.	and the second
	- Collected the four point GPS readings?	Yes No
No	tes:	**************************************
1	204 LOUGE AREA. MASOR CLEANING	will
N	ed to se completed poor to pes	ris <u>Rem</u> oval

R	ubble Pile Designation <u>BX</u>		
	ATE: 2-19-09		
1.	Are the rubble areas easily accessible?		
	- Can the area be accessed by driving in a car?	Yes	No
	- Can rubble be picked up by hand (< 1 ft²)?	Yes	No
2.	Are there any physical characteristics associated with the rubble that pose obvious		
	hazards? If yes, describe below.	Yes	No
3.	Are there any markings on the concrete that indicate where it may have originated?		
	If yes, describe below.	Yes	No
4.	Are there any oil stains on the surface of the rubble?	Yes	No
5.	Is the rubble currently serving a beneficial function (e.g., stream bank stabilization)?	Yes	No
	If yes, describe below.		
6.	Does the radiological survey indicate readings greater than background?	Yes	No
7.	Collected the four point GPS readings?	Yes	No
8.	If rubble has been removed by a previous DOE maintenance action, is the soil		
	underlying the rubble contaminated?		
	- Does the soil underlying the rubble have oil staining?	Yes	No
	If yes, then collect field and lab samples.		
	- Is the Rad survey > background?	Yes	No
	If yes, then collect field and lab samples of the soil beneath the removed rubble.	100	
	- Collected the four point GPS readings?	Yes	No
No	tes:		

DUE TO THE MINTER ICK STORM THE RUBBLE PILE WAS NOT SURVEYED OVERHEAD LIMBS AND/DIR DOWNED TREES POSE HEALTH & SAFETY CONCERNS. THE DEBRIS WILL HAVE TO BE REMOVED TO ALLOW FOR SAFE AGUESS.

R	ubble Pile Designation BX 3-11-89	
1.	Are the rubble areas easily accessible?	
	- Can the area be accessed by driving in a car?	(Yes No
	- Can rubble be picked up by hand (< 1 ft²)?	Yes No
2.	Are there any physical characteristics associated with the rubble that pose obvious	The secretary of the second
	hazards? If yes, describe below.	Yes No
3.	Are there any markings on the concrete that indicate where it may have originated	S. Connection
	If yes, describe below,	Yes No;
4.	Are there any oil stains on the surface of the rubble?	Yes No
5.	Is the rubble currently serving a beneficial function (e.g., stream bank stabilization)? Yes No
	If yes, describe below.	**************************************
6.	Does the radiological survey indicate readings greater than background?	Yes (No)
7.	Collected the four point GPS readings?	(Yes) No
8.	If rubble has been removed by a previous DOE maintenance action, is the soil	70
	underlying the rubble contaminated?	San Jan San San San San San San San San San S
	- Does the soil underlying the rubble have oil staining?	Yes No
	If yes, then collect field and lab samples.	and the second
	- Is the Rad survey > background?	Yes No
	If yes, then collect field and lab samples of the soil beneath the removed rubble.	
	- Collected the four point GPS readings?	Yes/No
No	tes:	eth e
	40 to use shield on PAD justiument	De to
	20 pickinity OF CYLINDER YARd.	
No. of Concession, Name of Street, or other Persons, Name of Street, or ot		
TERRI LANDON		

Rubble Pile Designation Z DATE: 2-12-09

1.	Are the	rubble	areas	easily	accessible?
----	---------	--------	-------	--------	-------------

- Can the area be accessed by driving in a car?	
---	--

Yes No

- Can rubble be picked up by hand (< 1 ft²)?

Yes No

2. Are there any physical characteristics associated with the rubble that pose obvious

hazards? If yes, describe below.

Yes No

3. Are there any markings on the concrete that indicate where it may have originated?

If yes, describe below.

Yes No

4. Are there any oil stains on the surface of the rubble?

Yes No

Is the rubble currently serving a beneficial function (e.g., stream bank stabilization)? Yes No
 If yes, describe below.

6. Does the radiological survey indicate readings greater than background?

- Does the soil underlying the rubble have oil staining?

Yes No

7. Collected the four point GPS readings?

Yes No

8. If rubble has been removed by a previous DOE maintenance action, is the soil

underlying the rubble contaminated?

Yes No

If yes, then collect field and lab samples.

- Is the Rad survey > background?

Yes No

If yes, then collect field and lab samples of the soil beneath the removed rubble.

- Collected the four point GPS readings?

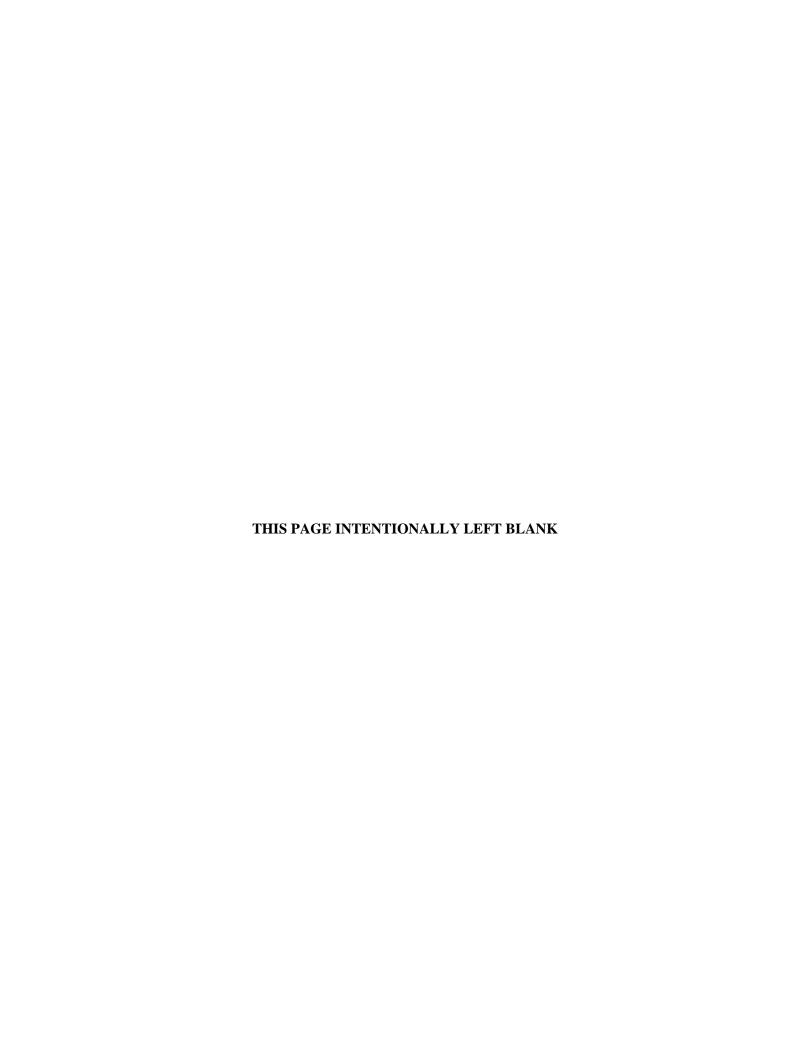
Yes No

Notes:


DUE TO THE WINTER ICE STORM THE RUBBLE
PILE WAS NOT SURVEYED OVERHEAD LIMBS
AND/DIR DOWNED TREES POSE HEALTH & SAFETY
CONCERNS, THE DEBRIS WILL HAVE TO BE REMOVED
TO ALLOW FOR SAFE AROSESS.

Ru	abble Pile Designation	
	3/17/09	
1.	Are the rubble areas easily accessible?	a O
	- Can the area be accessed by driving in a car?	Yes No
	- Can rubble be picked up by hand (< 1 ft ²)?	Yes No
2.	Are there any physical characteristics associated with the rubble that pose obvious	
	hazards? If yes, describe below.	Yes No
3.	Are there any markings on the concrete that indicate where it may have originated?	
	If yes, describe below.	Yes No
4.	Are there any oil stains on the surface of the rubble?	Yes No
5.	Is the rubble currently serving a beneficial function (e.g., stream bank stabilization)?	Yes No
	If yes, describe below.	
6.	Does the radiological survey indicate readings greater than background?	Yes (No)
7.	Collected the four point GPS readings?	Yes No
8.	If rubble has been removed by a previous DOE maintenance action, is the soil	(17)
	underlying the rubble contaminated?	
	- Does the soil underlying the rubble have oil staining?	Yes No
	If yes, then collect field and lab samples.	
	- Is the Rad survey > background?	Yes No
	If yes, then collect field and lab samples of the soil beneath the removed rubble.	
	- Collected the four point GPS readings?	Yes No
No	ites:	
0	LOCATRO IN WOODS, HAVE TO PAVICCI	AR & WALK

APPENDIX B (CD) FIXED AND FIELD LABORATORY RESULTS



(CD) FIXED AND FIELD LABORATORY RESULTS



APPENDIX C SOLID WASTE MANAGEMENT UNIT ASSESSMENT REPORT



Rubble Area KY-19 Solid Waste Management Unit (SWMU) Assessment Report

SWMU/AOC NUMBER: 565

DATE OF ORIGINAL SAR: 09/13/09

DATE OF SAR REVISIONS: NA

REGULATORY STATUS: Area of Concern (AOC)

LOCATION: Along Bayou Creek north of C-611 Water Treatment Plant

APPROXIMATE DIMENSION OR CAPACITY: Approximately 60 ft by 30 ft

FUNCTION: Used for erosion control along north wall of Bayou Creek, north of C-611 Water Treatment Plant.

BRIEF HISTORY: This area was discovered in November 2006, during walkover/radiological surveys after soil and rubble areas were found along Little Bayou and Bayou Creeks. This rubble area was designated as Rubble Area KY-19. The readings collected in November 2006 were 200 counts per minute (background is ~ 50 cpm), fixed contamination, for KY-19. The area was immediately posted. This area was further visited on February 17, 2009; however, it was unaccessible due to limbs fallen from the ice storm. The area was cleared and revisited on March 25, 2009, at which time only the top of the creek bank was accessible due to water in the creek.

PRESENT OPERATIONAL STATUS: Inactive; however, it is used for erosion control.

DATES OPERATED: Unknown

SITE/PROCESS DESCRIPTION: Unknown

WASTE DESCRIPTION: Fixed radiological readings of 200 counts per minute.

WASTE QUANTITY: The waste quantity is estimated to be less than 10 yd³.

SUMMARY OF ENVIRONMENTAL SAMPLING DATA: During the March 25, 2009, visit, the following information was gathered: 1) the area can be accessed by a vehicle, but the material is very large and cannot be picked up by hand; 2) the rubble is difficult to access once on-site due to steep incline of creek bank; 3) there are no markings indicating where the rubble may have originated; 4) there are no visible oil stains on the rubble; 5) the material is serving a beneficial function (erosion control of the creek bank); 6) the radiological readings obtained during March, 2009 on top of the creek bank were background. Radiological readings obtained on an accessible concrete slab within the creek bank during November, 2006 indicated 200 counts per minute fixed readings; and 7) GPS readings were collected.

DESCRIPTION OF RELEASE AND MEDIA AFFECTED:

GROUNDWATER:

SURFACE WATER:

None known

SOIL:

None known

None known

None known

None known

None known

None known

DOCUMENTATION OF NO RELEASE: No documentation identified.

IMPACT ON OR BY OTHER SWMU/AOC: There is no evidence that this AOC impacts or is being impacted by other SWMUs/AOCs.

PRG COMPARISON: N/A

RFI NECESSARY: Yes.

OPERABLE UNIT ASSIGNMENT: Soils Operable Unit

PHOTOGRAPH OF RUBBLE AREA KY-19 (AOC 565)

PLACE JPEG PIC LOCATED IN RUBBLE SER FOLDER HERE!

